Contents – Appendix 8

This section provides letters of consultation from the BLM sent to 60 representatives of 27 tribal governments potentially affected by the proposed project and to representatives of 26 tribal governments affected by the Devers-Valley No. 2 Alternative.

- Sample letter of consultation from the BLM regarding the proposed project
- Materials sent as attachments to the letters of consultation regarding the proposed project
- Mailing list for the above.
- Sample letter of consultation from the BLM regarding the Devers-Valley No. 2 Alternative
- Materials sent as attachments to the letters of consultation regarding the Devers-Valley No. 2 Alternative
- Mailing list for the above.

Responses of the 7 tribes listed below appear subsequently.

- Augustine Band of Cahuilla Indians
- Cahuilla Band of Indians
- Cabazon Band of Mission Indians
- Yavapai-Prescott Indian Tribe
- Havasupai Tribe
- Agua Caliente Band of Cahuilla Indians
- White Mountain Apache Tribe

May 2006 Draft EIR/EIS



Palm Springs/South Coast Field Office 690 W. Garnet Avenue P.O. Box 581260 North Palm Springs, CA 92258 www.ca.blm.gov/palmsprings



In Reply Refer To: CACA-19705/8120 (CA660)P

OCT 2 4 2005

CERTIFIED MAIL - RETURN RECEIPT REQUESTED

Raphael Bear, President Fort McDowell Yavapai Nation P.O. Box 17779 Fountain Hills, AZ 85269

Dear President Bear,

The Bureau of Land Management (BLM) recently informed you that we are currently evaluating three (3) similar, but separate, proposed electric power transmission system projects in California and Arizona that would variously include installation of new transmission lines, construction of new substations, and upgrades to existing substations. These three projects are referred to as the Blythe Energy Transmission Line Project, the Desert Southwest Transmission Line Project, and the Southern California Edison Devers to Palo Verde No. 2 Transmission Line Project (Proposed Project). Briefing papers for the three projects were also provided in the earlier notification. At this time, we would like to notify you that the BLM is beginning the initial scoping and public involvement phase for the Southern California Edison Devers to Palo Verde No. 2 Transmission Line Project. Attached for your reference are informational materials about the Proposed Project.

Southern California Edison Company (SCE) proposes to construct a new 230-mile, high-voltage electric transmission line between California and Arizona known as the Devers to Palo Verde No. 2 500 kilovolt (kV) transmission line. Operation of the proposed line would require that upgrades be made to certain existing SCE transmission facilities in California. The proposed line and transmission facility upgrades are known as the Devers to Palo Verde No. 2 Transmission Project (DPV2). DPV2 would be constructed within existing and new SCE transmission line rights-of-way. Construction of DPV2 would add transmission facilities necessary to import additional lower-cost electricity into California from the Southwest.

In addition to the construction of DPV2, related facilities would be constructed to enable safe and efficient system operations. These facilities include a system of compensation banks, improvements to existing substations, a new telecommunications site, and equipment and system upgrades.

The California Public Utilities Commission (CPUC) is the State lead agency for the preparation of the Environmental Impact Report (EIR) in compliance with the requirements of the California Environmental Quality Act (CEQA) (Public Resources Code Section 21000 et. seq.), CEQA implementing guidelines (California Code of Regulations [CCR] Title 14, Section 15000 et. seq.). BLM is the federal lead agency for the preparation of the Environmental Impact Statement (EIS) in compliance with the requirements of the National Environmental Policy Act (NEPA), the Council on Environmental Quality (CEQ) regulation for implementing NEPA (40 Code of Federal Regulations [CFR] 1500 – 1508), and the BLM NEPA guidance handbook (H-1790-1). A joint CPUC/BLM EIR/EIS is being prepared.

The purpose of this letter is to notify the Fort McDowell Yavapai Nation of the Proposed Project and to ask the tribe if it wishes to initiate government to government consultation regarding this project pursuant to the *Executive Memorandum of April 29, 1994*. BLM would value the participation of the tribe in identifying any issues or concerns that the tribe may have regarding this proposed project. BLM would be glad to meet with the tribe to brief you and to assist in identifying any issues or concerns. Please let us know if you need more information, would like to initiate formal government-to-government consultation for this project, or want to identify any issues or concerns that need to be addressed during the NHPA or NEPA review processes. We would also appreciate some notice if the Fort McDowell Yavapai Nation believes that the project lies outside your area of interest and you do not wish to consult or be contacted about this project in the future. You may informally contact us by phone, letter or email to let us know of your interest or preference for involvement in this proposed project. The BLM contact representatives for this project are:

John Kalish, Supervisor. Lands, Minerals & Recreation

Phone: 760-251-4849

Email: John Kalish@ca.blm.gov

Claude Kirby, Project Manager

Phone: 760-251-4850

Email: Claude Kirby@ca.blm.gov

Rolla Queen, Heritage and Cultural Resources Program

Phone: 951-697-5386

Gail Acheson Field Manager Palm Springs and South Coast Field Office Bureau of Land Management 690 West Garnet Avenue, P.O. Box 581260 North Palm Springs, California 92258-1260

We look forward to hearing from and consulting with you on this project.

Sincerely,

Eleva Mingueg Acting Gail Acheson Field Manager



Palm Springs/South Coast Field Office 690 W. Garnet Avenue P.O. Box 581260 North Palm Springs, CA 92258 www.ca.blm.gov/palmsprings



In Reply Refer To: CACA-19705/8120 (CA660)P

DOT 2 4 2005

CERTIFIED MAIL - RETURN RECEIPT REQUESTED

Carmen Bradley, Chairwoman Kaibab-Paiute Tribe HC65, Box 2 Fredonia, AZ 86022

Dear Chairwoman Bradley,

The Bureau of Land Management (BLM) recently informed you that we are currently evaluating three (3) similar, but separate, proposed electric power transmission system projects in California and Arizona that would variously include installation of new transmission lines, construction of new substations, and upgrades to existing substations. These three projects are referred to as the Blythe Energy Transmission Line Project, the Desert Southwest Transmission Line Project, and the Southern California Edison Devers to Palo Verde No. 2 Transmission Line Project (Proposed Project). Briefing papers for the three projects were also provided in the earlier notification. At this time, we would like to notify you that the BLM is beginning the initial scoping and public involvement phase for the Southern California Edison Devers to Palo Verde No. 2 Transmission Line Project. Attached for your reference are informational materials about the Proposed Project.

Southern California Edison Company (SCE) proposes to construct a new 230-mile, high-voltage electric transmission line between California and Arizona known as the Devers to Palo Verde No. 2 500 kilovolt (kV) transmission line. Operation of the proposed line would require that upgrades be made to certain existing SCE transmission facilities in California. The proposed line and transmission facility upgrades are known as the Devers to Palo Verde No. 2 Transmission Project (DPV2). DPV2 would be constructed within existing and new SCE transmission line rights-of-way. Construction of DPV2 would add transmission facilities necessary to import additional lower-cost electricity into California from the Southwest.

In addition to the construction of DPV2, related facilities would be constructed to enable safe and efficient system operations. These facilities include a system of compensation banks, improvements to existing substations, a new telecommunications site, and equipment and system upgrades.

The California Public Utilities Commission (CPUC) is the State lead agency for the preparation of the Environmental Impact Report (EIR) in compliance with the requirements of the California Environmental Quality Act (CEQA) (Public Resources Code Section 21000 et. seq.), CEQA implementing guidelines (California Code of Regulations [CCR] Title 14, Section 15000 et. seq.). BLM is the federal lead agency for the preparation of the Environmental Impact Statement (EIS) in compliance with the requirements of the National Environmental Policy Act (NEPA), the Council on Environmental Quality (CEQ) regulation for implementing NEPA (40 Code of Federal Regulations [CFR] 1500 – 1508), and the BLM NEPA guidance handbook (H-1790-1). A joint CPUC/BLM EIR/EIS is being prepared.

The purpose of this letter is to notify the Kaibab-Paiute Tribe of the Proposed Project and to ask the tribe if it wishes to initiate government to government consultation regarding this project pursuant to the *Executive Memorandum of April 29, 1994*. BLM would value the participation of the tribe in identifying any issues or concerns that the tribe may have regarding this proposed project. BLM would be glad to meet with the tribe to brief you and to assist in identifying any issues or concerns. Please let us know if you need more information, would like to initiate formal government-to-government consultation for this project, or want to identify any issues or concerns that need to be addressed during the NHPA or NEPA review processes. We would also appreciate some notice if the Kaibab-Paiute Tribe believes that the project lies outside your area of interest and you do not wish to consult or be contacted about this project in the future. You may informally contact us by phone, letter or email to let us know of your interest or preference for involvement in this proposed project. The BLM contact representatives for this project are:

John Kalish, Supervisor. Lands, Minerals & Recreation

Phone: 760-251-4849

Email: John Kalish@ca.blm.gov

Claude Kirby, Project Manager

Phone: 760-251-4850

Einail: Claude Kirby@ca.blm.gov

Rolla Queen, Heritage and Cultural Resources Program

Phone: 951-697-5386

Gail Acheson Field Manager Palm Springs and South Coast Field Office Bureau of Land Management 690 West Garnet Avenue, P.O. Box 581260 North Palm Springs, California 92258-1260

We look forward to hearing from and consulting with you on this project.

Sincerely,

Eleva Min greeg Acting Gail Acheson Field Manager



Palm Springs/South Coast Field Office 690 W. Garnet Avenue P.O. Box 581260 North Palm Springs, CA 92258 www.ca.blm.gov/palmsprings



In Reply Refer To: CACA-19705/8120 (CA660)P

OCT 2 4 2005

CERTIFIED MAIL - RETURN RECEIPT REQUESTED

Sherry Cordova, Chairwoman Cocopah Tribal Council County 15th & Avenue G Somerton, AZ 85350

Dear Chairwoman Cordova,

The Bureau of Land Management (BLM) recently informed you that we are currently evaluating three (3) similar, but separate, proposed electric power transmission system projects in California and Arizona that would variously include installation of new transmission lines, construction of new substations, and upgrades to existing substations. These three projects are referred to as the Blythe Energy Transmission Line Project, the Desert Southwest Transmission Line Project, and the Southern California Edison Devers to Palo Verde No. 2 Transmission Line Project (Proposed Project). Briefing papers for the three projects were also provided in the earlier notification. At this time, we would like to notify you that the BLM is beginning the initial scoping and public involvement phase for the Southern California Edison Devers to Palo Verde No. 2 Transmission Line Project. Attached for your reference are informational materials about the Proposed Project.

Southern California Edison Company (SCE) proposes to construct a new 230-mile, high-voltage electric transmission line between California and Arizona known as the Devers to Palo Verde No. 2 500 kilovolt (kV) transmission line. Operation of the proposed line would require that upgrades be made to certain existing SCE transmission facilities in California. The proposed line and transmission facility upgrades are known as the Devers to Palo Verde No. 2 Transmission Project (DPV2). DPV2 would be constructed within existing and new SCE transmission line rights-of-way. Construction of DPV2 would add transmission facilities necessary to import additional lower-cost electricity into California from the Southwest.

In addition to the construction of DPV2, related facilities would be constructed to enable safe and efficient system operations. These facilities include a system of compensation banks, improvements to existing substations, a new telecommunications site, and equipment and system upgrades.

The California Public Utilities Commission (CPUC) is the State lead agency for the preparation of the Environmental Impact Report (EIR) in compliance with the requirements of the California Environmental Quality Act (CEQA) (Public Resources Code Section 21000 et. seq.), CEQA implementing guidelines (California Code of Regulations [CCR] Title 14, Section 15000 et. seq.). BLM is the federal lead agency for the preparation of the Environmental Impact Statement (EIS) in compliance with the requirements of the National Environmental Policy Act (NEPA), the Council on Environmental Quality (CEQ) regulation for implementing NEPA (40 Code of Federal Regulations [CFR] 1500 – 1508), and the BLM NEPA guidance handbook (H-1790-1). A joint CPUC/BLM EIR/EIS is being prepared.

The purpose of this letter is to notify the Cocopah Tribal Council of the Proposed Project and to ask the tribe if it wishes to initiate government to government consultation regarding this project pursuant to the *Executive Memorandum of April 29, 1994*. BLM would value the participation of the tribe in identifying any issues or concerns that the tribe may have regarding this proposed project. BLM would be glad to meet with the tribe to brief you and to assist in identifying any issues or concerns. Please let us know if you need more information, would like to initiate formal government-to-government consultation for this project, or want to identify any issues or concerns that need to be addressed during the NHPA or NEPA review processes. We would also appreciate some notice if the Cocopah Tribal Council believes that the project lies outside your area of interest and you do not wish to consult or be contacted about this project in the future. You may informally contact us by phone, letter or email to let us know of your interest or preference for involvement in this proposed project. The BLM contact representatives for this project are:

John Kalish, Supervisor. Lands, Minerals & Recreation

Phone: 760-251-4849

Email: John Kalish@ca.blm.gov

Claude Kirby, Project Manager

Phone: 760-251-4850

Email: Claude Kirby@ca.blm.gov

Rolla Queen, Heritage and Cultural Resources Program

Phone: 951-697-5386

Gail Acheson Field Manager Palm Springs and South Coast Field Office Bureau of Land Management 690 West Garnet Avenue, P.O. Box 581260 North Palm Springs, California 92258-1260

We look forward to hearing from and consulting with you on this project.

Sincerely,

Acting Gail Acheson for Field Manager



Palm Springs/South Coast Field Office 690 W. Garnet Avenue P.O. Box 581260 North Palm Springs, CA 92258 www.ca.blm.gov/palmsprings



In Reply Refer To: CACA-19705/8120 (CA660)P

OCT 2 4 2005

CERTIFIED MAIL - RETURN RECEIPT REQUESTED

H. Paul Cuero, Jr., Chairman Campo Band of Mission Indians 36190 Church Road, Suite 1 Campo, CA 91906

Dear Chairman Cuero,

The Bureau of Land Management (BLM) recently informed you that we are currently evaluating three (3) similar, but separate, proposed electric power transmission system projects in California and Arizona that would variously include installation of new transmission lines, construction of new substations, and upgrades to existing substations. These three projects are referred to as the Blythe Energy Transmission Line Project, the Desert Southwest Transmission Line Project, and the Southern California Edison Devers to Palo Verde No. 2 Transmission Line Project (Proposed Project). Briefing papers for the three projects were also provided in the earlier notification. At this time, we would like to notify you that the BLM is beginning the initial scoping and public involvement phase for the Southern California Edison Devers to Palo Verde No. 2 Transmission Line Project. Attached for your reference are informational materials about the Proposed Project.

Southern California Edison Company (SCE) proposes to construct a new 230-mile, high-voltage electric transmission line between California and Arizona known as the Devers to Palo Verde No. 2 500 kilovolt (kV) transmission line. Operation of the proposed line would require that upgrades be made to certain existing SCE transmission facilities in California. The proposed line and transmission facility upgrades are known as the Devers to Palo Verde No. 2 Transmission Project (DPV2). DPV2 would be constructed within existing and new SCE transmission line rights-of-way. Construction of DPV2 would add transmission facilities necessary to import additional lower-cost electricity into California from the Southwest.

In addition to the construction of DPV2, related facilities would be constructed to enable safe and efficient system operations. These facilities include a system of compensation banks, improvements to existing substations, a new telecommunications site, and equipment and system upgrades.

The California Public Utilities Commission (CPUC) is the State lead agency for the preparation of the Environmental Impact Report (EIR) in compliance with the requirements of the California Environmental Quality Act (CEQA) (Public Resources Code Section 21000 et. seq.), CEQA implementing guidelines (California Code of Regulations [CCR] Title 14, Section 15000 et. seq.). BLM is the federal lead agency for the preparation of the Environmental Impact Statement (EIS) in compliance with the requirements of the National Environmental Policy Act (NEPA), the Council on Environmental Quality (CEQ) regulation for implementing NEPA (40 Code of Federal Regulations [CFR] 1500 – 1508), and the BLM NEPA guidance handbook (H-1790-1). A joint CPUC/BLM EIR/EIS is being prepared.

The purpose of this letter is to notify the Campo Band of Mission Indians of the Proposed Project and to ask the tribe if it wishes to initiate government to government consultation regarding this project pursuant to the *Executive Memorandum of April 29, 1994*. BLM would value the participation of the tribe in identifying any issues or concerns that the tribe may have regarding this proposed project. BLM would be glad to meet with the tribe to brief you and to assist in identifying any issues or concerns. Please let us know if you need more information, would like to initiate formal government-to-government consultation for this project, or want to identify any issues or concerns that need to be addressed during the NHPA or NEPA review processes. We would also appreciate some notice if the Campo Band of Mission Indians believes that the project hies outside your area of interest and you do not wish to consult or be contacted about this project in the future. You may informally contact us by phone, letter or email to let us know of your interest or preference for involvement in this proposed project. The BLM contact representatives for this project are:

John Kalish, Supervisor. Lands, Minerals & Recreation

Phone: 760-251-4849

Email: John Kalish@ca.blm.gov

Claude Kirby, Project Manager

Phone: 760-251-4850

Email: Claude Kirby@ca.blm.gov

Rolla Queen, Heritage and Cultural Resources Program

Phone: 951-697-5386

Gail Acheson Field Manager Palm Springs and South Coast Field Office Bureau of Land Management 690 West Garnet Avenue, P.O. Box 581260 North Palm Springs, California 92258-1260

We look forward to hearing from and consulting with you on this project.

Sincerely,

Elina Minguez Ading Gail Acheson for Field Manager



Palm Springs/South Coast Field Office 690 W. Garnet Avenue P.O. Box 581260 North Palm Springs, CA 92258 www.ca.blm.gov/palmsprings



In Reply Refer To: CACA-19705/8120 (CA660)P

DOT 2 4 2005

CERTIFIED MAIL - RETURN RECEIPT REQUESTED

Daniel Eddy, Jr., Chairman Colorado River Tribal Council Rt. 1, Box 23-B Parker, AZ 85344

Dear Chairman Eddy,

The Bureau of Land Management (BLM) recently informed you that we are currently evaluating three (3) similar, but separate, proposed electric power transmission system projects in California and Arizona that would variously include installation of new transmission lines, construction of new substations, and upgrades to existing substations. These three projects are referred to as the Blythe Energy Transmission Line Project, the Desert Southwest Transmission Line Project, and the Southern California Edison Devers to Palo Verde No. 2 Transmission Line Project (Proposed Project). Briefing papers for the three projects were also provided in the earlier notification. At this time, we would like to notify you that the BLM is beginning the initial scoping and public involvement phase for the Southern California Edison Devers to Palo Verde No. 2 Transmission Line Project. Attached for your reference are informational materials about the Proposed Project.

Southern California Edison Company (SCE) proposes to construct a new 230-mile, high-voltage electric transmission line between California and Arizona known as the Devers to Palo Verde No. 2 500 kilovolt (kV) transmission line. Operation of the proposed line would require that upgrades be made to certain existing SCE transmission facilities in California. The proposed line and transmission facility upgrades are known as the Devers to Palo Verde No. 2 Transmission Project (DPV2). DPV2 would be constructed within existing and new SCE transmission line rights-of-way. Construction of DPV2 would add transmission facilities necessary to import additional lower-cost electricity into California from the Southwest.

In addition to the construction of DPV2, related facilities would be constructed to enable safe and efficient system operations. These facilities include a system of compensation banks, improvements to existing substations, a new telecommunications site, and equipment and system upgrades.

The California Public Utilities Commission (CPUC) is the State lead agency for the preparation of the Environmental Impact Report (EIR) in compliance with the requirements of the California Environmental Quality Act (CEQA) (Public Resources Code Section 21000 et. seq.), CEQA implementing guidelines (California Code of Regulations [CCR] Title 14, Section 15000 et. seq.). BLM is the federal lead agency for the preparation of the Environmental Impact Statement (EIS) in compliance with the requirements of the National Environmental Policy Act (NEPA), the Council on Environmental Quality (CEQ) regulation for implementing NEPA (40 Code of Federal Regulations [CFR] 1500 – 1508), and the BLM NEPA guidance handbook (H-1790-1). A joint CPUC/BLM EIR/EIS is being prepared.

The purpose of this letter is to notify the Colorado River Tribal Council of the Proposed Project and to ask the tribe if it wishes to initiate government to government consultation regarding this project pursuant to the *Executive Memorandum of April 29, 1994*. BLM would value the participation of the tribe in identifying any issues or concerns that the tribe may have regarding this proposed project. BLM would be glad to meet with the tribe to brief you and to assist in identifying any issues or concerns. Please let us know if you need more information, would like to initiate formal government-to-government consultation for this project, or want to identify any issues or concerns that need to be addressed during the NHPA or NEPA review processes. We would also appreciate some notice if the Colorado River Tribal Council believes that the project lies outside your area of interest and you do not wish to consult or be contacted about this project in the future. You may informally contact us by phone, letter or email to let us know of your interest or preference for involvement in this proposed project. The BLM contact representatives for this project are:

John Kalish, Supervisor. Lands, Minerals & Recreation

Phone: 760-251-4849

Email: John_Kalish@ca.blm.gov

Claude Kirby, Project Manager Phone: 760-251-4850

Email: Claude Kirby@ca.blm.gov

Rolla Queen, Heritage and Cultural Resources Program

Phone: 951-697-5386

Gail Acheson Field Manager Palm Springs and South Coast Field Office Bureau of Land Management 690 West Garnet Avenue, P.O. Box 581260 North Palm Springs, California 92258-1260

We look forward to hearing from and consulting with you on this project.

Sincerely,

Elena Mi geeg Acting Gail Acheson for Field Manager



Palm Springs/South Coast Field Office 690 W. Garnet Avenue P.O. Box 581260 North Palm Springs, CA 92258 www.ca.blm.gov/palmsprings



In Reply Refer To: CACA-19705/8120 (CA660)P

SOT 2 4 2005

CERTIFIED MAIL - RETURN RECEIPT REQUESTED

Leroy Elliott, Chairman Manzanita Band of Mission Indians P.O. Box 1302 Boulevard, CA 91905

Dear Chairman Elliott,

The Bureau of Land Management (BLM) recently informed you that we are currently evaluating three (3) similar, but separate, proposed electric power transmission system projects in California and Arizona that would variously include installation of new transmission lines, construction of new substations, and upgrades to existing substations. These three projects are referred to as the Blythe Energy Transmission Line Project, the Desert Southwest Transmission Line Project, and the Southern California Edison Devers to Palo Verde No. 2 Transmission Line Project (Proposed Project). Briefing papers for the three projects were also provided in the earlier notification. At this time, we would like to notify you that the BLM is beginning the initial scoping and public involvement phase for the Southern California Edison Devers to Palo Verde No. 2 Transmission Line Project. Attached for your reference are informational materials about the Proposed Project.

Southern California Edison Company (SCE) proposes to construct a new 230-mile, high-voltage electric transmission line between California and Arizona known as the Devers to Palo Verde No. 2 500 kilovolt (kV) transmission line. Operation of the proposed line would require that upgrades be made to certain existing SCE transmission facilities in California. The proposed line and transmission facility upgrades are known as the Devers to Palo Verde No. 2 Transmission Project (DPV2). DPV2 would be constructed within existing and new SCE transmission line rights-of-way. Construction of DPV2 would add transmission facilities necessary to import additional lower-cost electricity into California from the Southwest.

In addition to the construction of DPV2, related facilities would be constructed to enable safe and efficient system operations. These facilities include a system of compensation banks, improvements to existing substations, a new telecommunications site, and equipment and system upgrades.

The California Public Utilities Commission (CPUC) is the State lead agency for the preparation of the Environmental Impact Report (EIR) in compliance with the requirements of the California Environmental Quality Act (CEQA) (Public Resources Code Section 21000 et. seq.), CEQA implementing guidelines (California Code of Regulations [CCR] Title 14, Section 15000 et. seq.). BLM is the federal lead agency for the preparation of the Environmental Impact Statement (EIS) in compliance with the requirements of the National Environmental Policy Act (NEPA), the Council on Environmental Quality (CEQ) regulation for implementing NEPA (40 Code of Federal Regulations [CFR] 1500 – 1508), and the BLM NEPA guidance handbook (H-1790-1). A joint CPUC/BLM EIR/EIS is being prepared.

The purpose of this letter is to notify the Manzanita Band of Mission Indians of the Proposed Project and to ask the tribe if it wishes to initiate government to government consultation regarding this project pursuant to the *Executive Memorandum of April 29, 1994*. BLM would value the participation of the tribe in identifying any issues or concerns that the tribe may have regarding this proposed project. BLM would be glad to meet with the tribe to brief you and to assist in identifying any issues or concerns. Please let us know if you need more information, would like to initiate formal government-to-government consultation for this project, or want to identify any issues or concerns that need to be addressed during the NHPA or NEPA review processes. We would also appreciate some notice if the Manzanita Band of Mission Indians believes that the project lies outside your area of interest and you do not wish to consult or be contacted about this project in the future. You may informally contact us by phone, letter or email to let us know of your interest or preference for involvement in this proposed project. The BLM contact representatives for this project are:

John Kalish, Supervisor. Lands, Minerals & Recreation

Phone: 760-251-4849

Email: John Kalish@ca.blm.gov

Claude Kirby, Project Manager

Phone: 760-251-4850

Email: Claude Kirby@ca.blm.gov

Rolla Queen, Heritage and Cultural Resources Program

Phone: 951-697-5386

Gail Acheson Field Manager Palm Springs and South Coast Field Office Bureau of Land Management 690 West Garnet Avenue, P.O. Box 581260 North Palm Springs, California 92258-1260

We look forward to hearing from and consulting with you on this project.

Sincerely,

Elma Mi guez Acting Gail Acheson for Field Manager





Palm Springs/South Coast Field Office 690 W. Garnet Avenue P.O. Box 581260 North Palm Springs, CA 92258 www.ca.blm.gov/palmsprings

In Reply Refer To: CACA-19705/8120 (CA660)P

1 1 4 200

CERTIFIED MAIL - RETURN RECEIPT REQUESTED

Terry Enos, Chairman Ak-Chin Indian Community 42507 West Peters & Nall Road Maricopa, AZ 85239

Dear Chairman Enos,

The Bureau of Land Management (BLM) recently informed you that we are currently evaluating three (3) similar, but separate, proposed electric power transmission system projects in California and Arizona that would variously include installation of new transmission lines, construction of new substations, and upgrades to existing substations. These three projects are referred to as the Blythe Energy Transmission Line Project, the Desert Southwest Transmission Line Project, and the Southern California Edison Devers to Palo Verde No. 2 Transmission Line Project (Proposed Project). Briefing papers for the three projects were also provided in the earlier notification. At this time, we would like to notify you that the BLM is beginning the initial scoping and public involvement phase for the Southern California Edison Devers to Palo Verde No. 2 Transmission Line Project. Attached for your reference are informational materials about the Proposed Project.

Southern California Edison Company (SCE) proposes to construct a new 230-mile, high-voltage electric transmission line between California and Arizona known as the Devers to Palo Verde No. 2 500 kilovolt (kV) transmission line. Operation of the proposed line would require that upgrades be made to certain existing SCE transmission facilities in California. The proposed line and transmission facility upgrades are known as the Devers to Palo Verde No. 2 Transmission Project (DPV2). DPV2 would be constructed within existing and new SCE transmission line rights-of-way. Construction of DPV2 would add transmission facilities necessary to import additional lower-cost electricity into California from the Southwest.

In addition to the construction of DPV2, related facilities would be constructed to enable safe and efficient system operations. These facilities include a system of compensation banks, improvements to existing substations, a new telecommunications site, and equipment and system upgrades.

The California Public Utilities Commission (CPUC) is the State lead agency for the preparation of the Environmental Impact Report (EIR) in compliance with the requirements of the California Environmental Quality Act (CEQA) (Public Resources Code Section 21000 et. seq.), CEQA implementing guidelines (California Code of Regulations [CCR] Title 14, Section 15000 et. seq.). BLM is the federal lead agency for the preparation of the Environmental Impact Statement (EIS) in compliance with the requirements of the National Environmental Policy Act (NEPA), the Council on Environmental Quality (CEQ) regulation for implementing NEPA (40 Code of Federal Regulations [CFR] 1500 – 1508), and the BLM NEPA guidance handbook (H-1790-1). A joint CPUC/BLM EIR/EIS is being prepared.

The purpose of this letter is to notify the Ak-Chin Indian Community of the Proposed Project and to ask the tribe if it wishes to initiate government to government consultation regarding this project pursuant to the *Executive Memorandum of April 29, 1994*. BLM would value the participation of the tribe in identifying any issues or concerns that the tribe may have regarding this proposed project. BLM would be glad to meet with the tribe to brief you and to assist in identifying any issues or concerns. Please let us know if you need more information, would like to initiate formal government-to-government consultation for this project, or want to identify any issues or concerns that need to be addressed during the NHPA or NEPA review processes. We would also appreciate some notice if the Ak-Chin Indian Community believes that the project lies outside your area of interest and you do not wish to consult or be contacted about this project in the future. You may informally contact us by phone, letter or email to let us know of your interest or preference for involvement in this proposed project. The BLM contact representatives for this project are:

John Kalish, Supervisor. Lands, Minerals & Recreation

Phone: 760-251-4849

Email: John Kalish@ca.blm.gov

Claude Kirby, Project Manager

Phone: 760-251-4850

Email: Claude Kirby@ca.blm.gov

Rolla Queen, Heritage and Cultural Resources Program

Phone: 951-697-5386

Gail Acheson Field Manager Palm Springs and South Coast Field Office Bureau of Land Management 690 West Garnet Avenue, P.O. Box 581260 North Palm Springs, California 92258-1260

We look forward to hearing from and consulting with you on this project.

Sincerely,

Elena Mir queg Acting Gail Acheson for Field Manager



Palm Springs/South Coast Field Office 690 W. Garnet Avenue P.O. Box 581260 North Palm Springs, CA 92258 www.ca.blm.gov/palmsprings



In Reply Refer To: CACA-19705/8120 (CA660)P

OCT 2 4 2005

CERTIFIED MAIL - RETURN RECEIPT REQUESTED

Jamie Fullmer, Chairman Yavapai-Apache Nation 2400 West Datsi Street Camp Verde, AZ 86322

Dear Chairman Fullmer,

The Bureau of Land Management (BLM) recently informed you that we are currently evaluating three (3) similar, but separate, proposed electric power transmission system projects in California and Arizona that would variously include installation of new transmission lines, construction of new substations, and upgrades to existing substations. These three projects are referred to as the Blythe Energy Transmission Line Project, the Desert Southwest Transmission Line Project, and the Southern California Edison Devers to Palo Verde No. 2 Transmission Line Project (Proposed Project). Briefing papers for the three projects were also provided in the earlier notification. At this time, we would like to notify you that the BLM is beginning the initial scoping and public involvement phase for the Southern California Edison Devers to Palo Verde No. 2 Transmission Line Project. Attached for your reference are informational materials about the Proposed Project.

Southern California Edison Company (SCE) proposes to construct a new 230-mile, high-voltage electric transmission line between California and Arizona known as the Devers to Palo Verde No. 2 500 kilovolt (kV) transmission line. Operation of the proposed line would require that upgrades be made to certain existing SCE transmission facilities in California. The proposed line and transmission facility upgrades are known as the Devers to Palo Verde No. 2 Transmission Project (DPV2). DPV2 would be constructed within existing and new SCE transmission line rights-of-way. Construction of DPV2 would add transmission facilities necessary to import additional lower-cost electricity into California from the Southwest.

In addition to the construction of DPV2, related facilities would be constructed to enable safe and efficient system operations. These facilities include a system of compensation banks, improvements to existing substations, a new telecommunications site, and equipment and system upgrades.

The California Public Utilities Commission (CPUC) is the State lead agency for the preparation of the Environmental Impact Report (EIR) in compliance with the requirements of the California Environmental Quality Act (CEQA) (Public Resources Code Section 21000 et. seq.), CEQA implementing guidelines (California Code of Regulations [CCR] Title 14, Section 15000 et. seq.). BLM is the federal lead agency for the preparation of the Environmental Impact Statement (EIS) in compliance with the requirements of the National Environmental Policy Act (NEPA), the Council on Environmental Quality (CEQ) regulation for implementing NEPA (40 Code of Federal Regulations [CFR] 1500 – 1508), and the BLM NEPA guidance handbook (H-1790-1). A joint CPUC/BLM EIR/EIS is being prepared.

The purpose of this letter is to notify the Yavapai-Apache Nation of the Proposed Project and to ask the tribe if it wishes to initiate government to government consultation regarding this project pursuant to the *Executive Memorandum of April 29, 1994*. BLM would value the participation of the tribe in identifying any issues or concerns that the tribe may have regarding this proposed project. BLM would be glad to meet with the tribe to brief you and to assist in identifying any issues or concerns. Please let us know if you need more information, would like to initiate formal government-to-government consultation for this project, or want to identify any issues or concerns that need to be addressed during the NHPA or NEPA review processes. We would also appreciate some notice if the Yavapai-Apache Nation believes that the project lies outside your area of interest and you do not wish to consult or be contacted about this project in the future. You may informally contact us by phone, letter or email to let us know of your interest or preference for involvement in this proposed project. The BLM contact representatives for this project are:

John Kalish, Supervisor. Lands, Minerals & Recreation

Phone: 760-251-4849

Email: John Kalish@ca.blm.gov

Claude Kirby, Project Manager

Phone: 760-251-4850

Email: Claude Kirby@ca.blm.goy

Rolla Queen, Heritage and Cultural Resources Program

Phone: 951-697-5386

Gail Acheson Field Manager Palm Springs and South Coast Field Office Bureau of Land Management 690 West Garnet Avenue, P.O. Box 581260 North Palm Springs, California 92258-1260

We look forward to hearing from and consulting with you on this project.

Sincerely,

Elena Mingeley Acting Gail Acheson Jer Field Manager

7



Palm Springs/South Coast Field Office 690 W. Garnet Avenue P.O. Box 581260 North Palm Springs, CA 92258 www.ca.blm.gov/palmsprings



In Reply Refer To: CACA-19705/8120 (CA660)P

OCT 2 4 2005

CERTIFIED MAIL - RETURN RECEIPT REQUESTED

Michael Jackson, Sr., President Fort Yuma Quechan Tribe P.O. Box 1899 Yuma, AZ 85366-1899

Dear President Jackson,

The Bureau of Land Management (BLM) recently informed you that we are currently evaluating three (3) similar, but separate, proposed electric power transmission system projects in California and Arizona that would variously include installation of new transmission lines, construction of new substations, and upgrades to existing substations. These three projects are referred to as the Blythe Energy Transmission Line Project, the Desert Southwest Transmission Line Project, and the Southern California Edison Devers to Palo Verde No. 2 Transmission Line Project (Proposed Project). Briefing papers for the three projects were also provided in the earlier notification. At this time, we would like to notify you that the BLM is beginning the initial scoping and public involvement phase for the Southern California Edison Devers to Palo Verde No. 2 Transmission Line Project. Attached for your reference are informational materials about the Proposed Project.

Southern California Edison Company (SCE) proposes to construct a new 230-mile, high-voltage electric transmission line between California and Arizona known as the Devers to Palo Verde No. 2 500 kilovolt (kV) transmission line. Operation of the proposed line would require that upgrades be made to certain existing SCE transmission facilities in California. The proposed line and transmission facility upgrades are known as the Devers to Palo Verde No. 2 Transmission Project (DPV2). DPV2 would be constructed within existing and new SCE transmission line rights-of-way. Construction of DPV2 would add transmission facilities necessary to import additional lower-cost electricity into California from the Southwest.

In addition to the construction of DPV2, related facilities would be constructed to enable safe and efficient system operations. These facilities include a system of compensation banks, improvements to existing substations, a new telecommunications site, and equipment and system upgrades.

The California Public Utilities Commission (CPUC) is the State lead agency for the preparation of the Environmental Impact Report (EIR) in compliance with the requirements of the California Environmental Quality Act (CEQA) (Public Resources Code Section 21000 et. seq.), CEQA implementing guidelines (California Code of Regulations [CCR] Title 14, Section 15000 et. seq.). BLM is the federal lead agency for the preparation of the Environmental Impact Statement (EIS) in compliance with the requirements of the National Environmental Policy Act (NEPA), the Council on Environmental Quality (CEQ) regulation for implementing NEPA (40 Code of Federal Regulations [CFR] 1500 – 1508), and the BLM NEPA guidance handbook (H-1790-1). A joint CPUC/BLM EIR/EIS is being prepared.

The purpose of this letter is to notify the Fort Yuma Quechan Tribe of the Proposed Project and to ask the tribe if it wishes to initiate government to government consultation regarding this project pursuant to the *Executive Memorandum of April 29, 1994*. BLM would value the participation of the tribe in identifying any issues or concerns that the tribe may have regarding this proposed project. BLM would be glad to meet with the tribe to brief you and to assist in identifying any issues or concerns. Please let us know if you need more information, would like to initiate formal government-to-government consultation for this project, or want to identify any issues or concerns that need to be addressed during the NHPA or NEPA review processes. We would also appreciate some notice if the Fort Yuma Quechan Tribe believes that the project lies outside your area of interest and you do not wish to consult or be contacted about this project in the future. You may informally contact us by phone, letter or email to let us know of your interest or preference for involvement in this proposed project. The BLM contact representatives for this project are:

John Kalish, Supervisor. Lands, Minerals & Recreation

Phone: 760-251-4849

Email: John Kalish@ca.blm.gov

Claude Kirby, Project Manager

Phone: 760-251-4850

Email: Claude Kirby@ca.blm.gov

Rolla Queen, Heritage and Cultural Resources Program

Phone: 951-697-5386

Gail Acheson Field Manager Palm Springs and South Coast Field Office Bureau of Land Management 690 West Garnet Avenue, P.O. Box 581260 North Palm Springs, California 92258-1260

We look forward to hearing from and consulting with you on this project.

Sincerely,

Elena Min Geleg Acting Gail Acheson for Field Manager



Palm Springs/South Coast Field Office 690 W. Garnet Avenue P.O. Box 581260 North Palm Springs, CA 92258 www.ca.blm.gov/palmsprings



In Reply Refer To: CACA-19705/8120 (CA660)P

OCT 2 4 715

CERTIFIED MAIL - RETURN RECEIPT REQUESTED

John James, Chairman Cabazon Band of Mission Indians 84-245 Indio Springs Drive Indio, CA 92203-3449

Dear Chairman James,

The Bureau of Land Management (BLM) recently informed you that we are currently evaluating three (3) similar, but separate, proposed electric power transmission system projects in California and Arizona that would variously include installation of new transmission lines, construction of new substations, and upgrades to existing substations. These three projects are referred to as the Blythe Energy Transmission Line Project, the Desert Southwest Transmission Line Project, and the Southern California Edison Devers to Palo Verde No. 2 Transmission Line Project (Proposed Project). Briefing papers for the three projects were also provided in the earlier notification. At this time, we would like to notify you that the BLM is beginning the initial scoping and public involvement phase for the Southern California Edison Devers to Palo Verde No. 2 Transmission Line Project. Attached for your reference are informational materials about the Proposed Project.

Southern California Edison Company (SCE) proposes to construct a new 230-mile, high-voltage electric transmission line between California and Arizona known as the Devers to Palo Verde No. 2 500 kilovolt (kV) transmission line. Operation of the proposed line would require that upgrades be made to certain existing SCE transmission facilities in California. The proposed line and transmission facility upgrades are known as the Devers to Palo Verde No. 2 Transmission Project (DPV2). DPV2 would be constructed within existing and new SCE transmission line rights-of-way. Construction of DPV2 would add transmission facilities necessary to import additional lower-cost electricity into California from the Southwest.

In addition to the construction of DPV2, related facilities would be constructed to enable safe and efficient system operations. These facilities include a system of compensation banks, improvements to existing substations, a new telecommunications site, and equipment and system upgrades.

The California Public Utilities Commission (CPUC) is the State lead agency for the preparation of the Environmental Impact Report (EIR) in compliance with the requirements of the California Environmental Quality Act (CEQA) (Public Resources Code Section 21000 et. seq.), CEQA implementing guidelines (California Code of Regulations [CCR] Title 14, Section 15000 et. seq.). BLM is the federal lead agency for the preparation of the Environmental Impact Statement (EIS) in compliance with the requirements of the National Environmental Policy Act (NEPA), the Council on Environmental Quality (CEQ) regulation for implementing NEPA (40 Code of Federal Regulations [CFR] 1500 – 1508), and the BLM NEPA guidance handbook (H-1790-1). A joint CPUC/BLM EIR/EIS is being prepared.

The purpose of this letter is to notify the Cabazon Band of Mission Indians of the Proposed Project and to ask the tribe if it wishes to initiate government to government consultation regarding this project pursuant to the *Executive Memorandum of April 29, 1994*. BLM would value the participation of the tribe in identifying any issues or concerns that the tribe may have regarding this proposed project. BLM would be glad to meet with the tribe to brief you and to assist in identifying any issues or concerns. Please let us know if you need more information, would like to initiate formal government-to-government consultation for this project, or want to identify any issues or concerns that need to be addressed during the NHPA or NEPA review processes. We would also appreciate some notice if the Cabazon Band of Mission Indians believes that the project lies outside your area of interest and you do not wish to consult or be contacted about this project in the future. You may informally contact us by phone, letter or email to let us know of your interest or preference for involvement in this proposed project. The BLM contact representatives for this project are:

John Kalish, Supervisor. Lands, Minerals & Recreation

Phone: 760-251-4849

Email: John Kalish@ca.blm.gov

Claude Kirby, Project Manager

Phone: 760-251-4850

Email: Claude Kirby@ca.blm.gov

Rolla Queen, Heritage and Cultural Resources Program

Phone: 951-697-5386

Gail Acheson Field Manager Palm Springs and South Coast Field Office Bureau of Land Management 690 West Garnet Avenue, P.O. Box 581260 North Palm Springs, California 92258-1260

We look forward to hearing from and consulting with you on this project.

Sincerely,

Acting Gail Acheson Jer Field Manager



Palm Springs/South Coast Field Office 690 W. Garnet Avenue P.O. Box 581260 North Palm Springs, CA 92258 www.ca.blm.gov/palmsprings



In Reply Refer To: CACA-19705/8120 (CA660)P

OCT 2 4 2005

CERTIFIED MAIL - RETURN RECEIPT REQUESTED

Ernie Jones, Sr., President Yavapai-Prescott Indian Tribe 530 East Merritt Street Prescott, AZ 86301

Dear President Jones,

The Bureau of Land Management (BLM) recently informed you that we are currently evaluating three (3) similar, but separate, proposed electric power transmission system projects in California and Arizona that would variously include installation of new transmission lines, construction of new substations, and upgrades to existing substations. These three projects are referred to as the Blythe Energy Transmission Line Project, the Desert Southwest Transmission Line Project, and the Southern California Edison Devers to Palo Verde No. 2 Transmission Line Project (Proposed Project). Briefing papers for the three projects were also provided in the earlier notification. At this time, we would like to notify you that the BLM is beginning the initial scoping and public involvement phase for the Southern California Edison Devers to Palo Verde No. 2 Transmission Line Project. Attached for your reference are informational materials about the Proposed Project.

Southern California Edison Company (SCE) proposes to construct a new 230-mile, high-voltage electric transmission line between California and Arizona known as the Devers to Palo Verde No. 2 500 kilovolt (kV) transmission line. Operation of the proposed line would require that upgrades be made to certain existing SCE transmission facilities in California. The proposed line and transmission facility upgrades are known as the Devers to Palo Verde No. 2 Transmission Project (DPV2). DPV2 would be constructed within existing and new SCE transmission line rights-of-way. Construction of DPV2 would add transmission facilities necessary to import additional lower-cost electricity into California from the Southwest.

In addition to the construction of DPV2, related facilities would be constructed to enable safe and efficient system operations. These facilities include a system of compensation banks, improvements to existing substations, a new telecommunications site, and equipment and system upgrades.

The California Public Utilities Commission (CPUC) is the State lead agency for the preparation of the Environmental Impact Report (EIR) in compliance with the requirements of the California Environmental Quality Act (CEQA) (Public Resources Code Section 21000 et. seq.), CEQA implementing guidelines (California Code of Regulations [CCR] Title 14, Section 15000 et. seq.). BLM is the federal lead agency for the preparation of the Environmental Impact Statement (EIS) in compliance with the requirements of the National Environmental Policy Act (NEPA), the Council on Environmental Quality (CEQ) regulation for implementing NEPA (40 Code of Federal Regulations [CFR] 1500 – 1508), and the BLM NEPA guidance handbook (H-1790-1). A joint CPUC/BLM EIR/EIS is being prepared.

The purpose of this letter is to notify the Yavapai-Prescott Indian Tribe of the Proposed Project and to ask the tribe if it wishes to initiate government to government consultation regarding this project pursuant to the *Executive Memorandum of April 29, 1994*. BLM would value the participation of the tribe in identifying any issues or concerns that the tribe may have regarding this proposed project. BLM would be glad to meet with the tribe to brief you and to assist in identifying any issues or concerns. Please let us know if you need more information, would like to initiate formal government-to-government consultation for this project, or want to identify any issues or concerns that need to be addressed during the NHPA or NEPA review processes. We would also appreciate some notice if the Yavapai-Prescott Indian Tribe believes that the project lies outside your area of interest and you do not wish to consult or be contacted about this project in the future. You may informally contact us by phone, letter or email to let us know of your interest or preference for involvement in this proposed project. The BLM contact representatives for this project are:

John Kalish, Supervisor. Lands, Minerals & Recreation

Phone: 760-251-4849

Email: John Kalish@ca.blm.gov

Claude Kirby, Project Manager

Phone: 760-251-4850

Email: Claude Kirby@ca.blm.gov

Rolla Queen, Heritage and Cultural Resources Program

Phone: 951-697-5386

Gail Acheson Field Manager Palm Springs and South Coast Field Office Bureau of Land Management 690 West Garnet Avenue, P.O. Box 581260 North Palm Springs, California 92258-1260

We look forward to hearing from and consulting with you on this project.

Sincerely,

Elever Minguez Acting Gail Acheson for Field Manager



Palm Springs/South Coast Field Office 690 W. Garnet Avenue P.O. Box 581260 North Palm Springs, CA 92258 www.ca.blm.gov/palmsprings



In Reply Refer To: CACA-19705/8120 (CA660)P

OCT 2 4 2015

CERTIFIED MAIL - RETURN RECEIPT REQUESTED

Maurice Lyons, Chairman Morongo Band of Mission Indians 11581 Potrero Road Banning, CA 92220

Dear Chairman Lyons,

The Bureau of Land Management (BLM) recently informed you that we are currently evaluating three (3) similar, but separate, proposed electric power transmission system projects in California and Arizona that would variously include installation of new transmission lines, construction of new substations, and upgrades to existing substations. These three projects are referred to as the Blythe Energy Transmission Line Project, the Desert Southwest Transmission Line Project, and the Southern California Edison Devers to Palo Verde No. 2 Transmission Line Project (Proposed Project). Briefing papers for the three projects were also provided in the earlier notification. At this time, we would like to notify you that the BLM is beginning the initial scoping and public involvement phase for the Southern California Edison Devers to Palo Verde No. 2 Transmission Line Project. Attached for your reference are informational materials about the Proposed Project.

Southern California Edison Company (SCE) proposes to construct a new 230-mile, high-voltage electric transmission line between California and Arizona known as the Devers to Palo Verde No. 2 500 kilovolt (kV) transmission line. Operation of the proposed line would require that upgrades be made to certain existing SCE transmission facilities in California. The proposed line and transmission facility upgrades are known as the Devers to Palo Verde No. 2 Transmission Project (DPV2). DPV2 would be constructed within existing and new SCE transmission line rights-of-way. Construction of DPV2 would add transmission facilities necessary to import additional lower-cost electricity into California from the Southwest.

In addition to the construction of DPV2, related facilities would be constructed to enable safe and efficient system operations. These facilities include a system of compensation banks, improvements to existing substations, a new telecommunications site, and equipment and system upgrades.

The California Public Utilities Commission (CPUC) is the State lead agency for the preparation of the Environmental Impact Report (EIR) in compliance with the requirements of the California Environmental Quality Act (CEQA) (Public Resources Code Section 21000 et. seq.), CEQA implementing guidelines (California Code of Regulations [CCR] Title 14, Section 15000 et. seq.). BLM is the federal lead agency for the preparation of the Environmental Impact Statement (EIS) in compliance with the requirements of the National Environmental Policy Act (NEPA), the Council on Environmental Quality (CEQ) regulation for implementing NEPA (40 Code of Federal Regulations [CFR] 1500 – 1508), and the BLM NEPA guidance handbook (H-1790-1). A joint CPUC/BLM EIR/EIS is being prepared.

The purpose of this letter is to notify the Morongo Band of Mission Indians of the Proposed Project and to ask the tribe if it wishes to initiate government to government consultation regarding this project pursuant to the *Executive Memorandum of April 29, 1994*. BLM would value the participation of the tribe in identifying any issues or concerns that the tribe may have regarding this proposed project. BLM would be glad to meet with the tribe to brief you and to assist in identifying any issues or concerns. Please let us know if you need more information, would like to initiate formal government-to-government consultation for this project, or want to identify any issues or concerns that need to be addressed during the NHPA or NEPA review processes. We would also appreciate some notice if the Morongo Band of Mission Indians believes that the project lies outside your area of interest and you do not wish to consult or be contacted about this project in the future. You may informally contact us by phone, letter or email to let us know of your interest or preference for involvement in this proposed project. The BLM contact representatives for this project are:

John Kalish, Supervisor. Lands, Minerals & Recreation

Phone: 760-251-4849

Email: John Kalish@ca.blm.gov

Claude Kirby, Project Manager

Phone: 760-251-4850

Email: Claude Kirby@ca.blm.gov

Rolla Queen, Heritage and Cultural Resources Program

Phone: 951-697-5386

Gail Acheson Field Manager Palm Springs and South Coast Field Office Bureau of Land Management 690 West Garnet Avenue, P.O. Box 581260 North Palm Springs, California 92258-1260

We look forward to hearing from and consulting with you on this project.

Sincerely,

Elma Wingley Acting Gail Acheson Field Manager



Palm Springs/South Coast Field Office 690 W. Garnet Avenue P.O. Box 581260 North Palm Springs, CA 92258 www.ca.blm.gov/palmsprings



In Reply Refer To: CACA-19705/8120 (CA660)P

OCT 2 4 2013

CERTIFIED MAIL - RETURN RECEIPT REQUESTED

Deron Marquez, Chairman San Manuel Band of Mission Indians P.O. Box 266 Patton, CA 92369

Dear Chairman Marquez,

The Bureau of Land Management (BLM) recently informed you that we are currently evaluating three (3) similar, but separate, proposed electric power transmission system projects in California and Arizona that would variously include installation of new transmission lines, construction of new substations, and upgrades to existing substations. These three projects are referred to as the Blythe Energy Transmission Line Project, the Desert Southwest Transmission Line Project, and the Southern California Edison Devers to Palo Verde No. 2 Transmission Line Project (Proposed Project). Briefing papers for the three projects were also provided in the earlier notification. At this time, we would like to notify you that the BLM is beginning the initial scoping and public involvement phase for the Southern California Edison Devers to Palo Verde No. 2 Transmission Line Project. Attached for your reference are informational materials about the Proposed Project.

Southern California Edison Company (SCE) proposes to construct a new 230-mile, high-voltage electric transmission line between California and Arizona known as the Devers to Palo Verde No. 2 500 kilovolt (kV) transmission line. Operation of the proposed line would require that upgrades be made to certain existing SCE transmission facilities in California. The proposed line and transmission facility upgrades are known as the Devers to Palo Verde No. 2 Transmission Project (DPV2). DPV2 would be constructed within existing and new SCE transmission line rights-of-way. Construction of DPV2 would add transmission facilities necessary to import additional lower-cost electricity into California from the Southwest.

In addition to the construction of DPV2, related facilities would be constructed to enable safe and efficient system operations. These facilities include a system of compensation banks, improvements to existing substations, a new telecommunications site, and equipment and system upgrades.

The California Public Utilities Commission (CPUC) is the State lead agency for the preparation of the Environmental Impact Report (EIR) in compliance with the requirements of the California Environmental Quality Act (CEQA) (Public Resources Code Section 21000 et. seq.), CEQA implementing guidelines (California Code of Regulations [CCR] Title 14, Section 15000 et. seq.). BLM is the federal lead agency for the preparation of the Environmental Impact Statement (EIS) in compliance with the requirements of the National Environmental Policy Act (NEPA), the Council on Environmental Quality (CEQ) regulation for implementing NEPA (40 Code of Federal Regulations [CFR] 1500 – 1508), and the BLM NEPA guidance handbook (H-1790-1). A joint CPUC/BLM EIR/EIS is being prepared.

The purpose of this letter is to notify the San Manuel Band of Mission Indians of the Proposed Project and to ask the tribe if it wishes to initiate government to government consultation regarding this project pursuant to the *Executive Memorandum of April 29, 1994*. BLM would value the participation of the tribe in identifying any issues or concerns that the tribe may have regarding this proposed project. BLM would be glad to meet with the tribe to brief you and to assist in identifying any issues or concerns. Please let us know if you need more information, would like to initiate formal government-to-government consultation for this project, or want to identify any issues or concerns that need to be addressed during the NHPA or NEPA review processes. We would also appreciate some notice if the San Manuel Band of Mission Indians believes that the project lies outside your area of interest and you do not wish to consult or be contacted about this project in the future. You may informally contact us by phone, letter or email to let us know of your interest or preference for involvement in this proposed project. The BLM contact representatives for this project are:

John Kalish, Supervisor. Lands, Minerals & Recreation

Phone: 760-251-4849

Email: John_Kalish@ca.blm.gov

Claude Kirby, Project Manager

Phone: 760-251-4850

Email: Claude Kirby@ca.blm.gov

Rolla Queen, Heritage and Cultural Resources Program

Phone: 951-697-5386

Gail Acheson Field Manager Palm Springs and South Coast Field Office Bureau of Land Management 690 West Garnet Avenue, P.O. Box 581260 North Palm Springs, California 92258-1260

We look forward to hearing from and consulting with you on this project.

Sincerely,

Eleva Min Breez Acting Gail Acheson Jon Field Manager



REAU OF LAND MANAGEMEN I

Palm Springs/South Coast Field Office 690 W. Garnet Avenue P.O. Box 581260 North Palm Springs, CA 92258 www.ca.blm.gov/palmsprings



In Reply Refer To: CACA-19705/8120 (CA660)P

OCT 2 4 2005

CERTIFIED MAIL - RETURN RECEIPT REQUESTED

Mary Ann Martin, Chairwoman Augustine Band of Mission Indians P.O. Box 846 Coachella, CA 92236

Dear Chairwoman Martin,

The Bureau of Land Management (BLM) recently informed you that we are currently evaluating three (3) similar, but separate, proposed electric power transmission system projects in California and Arizona that would variously include installation of new transmission lines, construction of new substations, and upgrades to existing substations. These three projects are referred to as the Blythe Energy Transmission Line Project, the Desert Southwest Transmission Line Project, and the Southern California Edison Devers to Palo Verde No. 2 Transmission Line Project (Proposed Project). Briefing papers for the three projects were also provided in the earlier notification. At this time, we would like to notify you that the BLM is beginning the initial scoping and public involvement phase for the Southern California Edison Devers to Palo Verde No. 2 Transmission Line Project. Attached for your reference are informational materials about the Proposed Project.

Southern California Edison Company (SCE) proposes to construct a new 230-mile, high-voltage electric transmission line between California and Arizona known as the Devers to Palo Verde No. 2 500 kilovolt (kV) transmission line. Operation of the proposed line would require that upgrades be made to certain existing SCE transmission facilities in California. The proposed line and transmission facility upgrades are known as the Devers to Palo Verde No. 2 Transmission Project (DPV2). DPV2 would be constructed within existing and new SCE transmission line rights-of-way. Construction of DPV2 would add transmission facilities necessary to import additional lower-cost electricity into California from the Southwest.

In addition to the construction of DPV2, related facilities would be constructed to enable safe and efficient system operations. These facilities include a system of compensation banks, improvements to existing substations, a new telecommunications site, and equipment and system upgrades.

The California Public Utilities Commission (CPUC) is the State lead agency for the preparation of the Environmental Impact Report (EIR) in compliance with the requirements of the California Environmental Quality Act (CEQA) (Public Resources Code Section 21000 et. seq.), CEQA implementing guidelines (California Code of Regulations [CCR] Title 14, Section 15000 et. seq.). BLM is the federal lead agency for the preparation of the Environmental Impact Statement (EIS) in compliance with the requirements of the National Environmental Policy Act (NEPA), the Council on Environmental Quality (CEQ) regulation for implementing NEPA (40 Code of Federal Regulations [CFR] 1500 – 1508), and the BLM NEPA guidance handbook (H-1790-1). A joint CPUC/BLM EIR/EIS is being prepared.

The purpose of this letter is to notify the Augustine Band of Mission Indians of the Proposed Project and to ask the tribe if it wishes to initiate government to government consultation regarding this project pursuant to the *Executive Memorandum of April 29, 1994*. BLM would value the participation of the tribe in identifying any issues or concerns that the tribe may have regarding this proposed project. BLM would be glad to meet with the tribe to brief you and to assist in identifying any issues or concerns. Please let us know if you need more information, would like to initiate formal government-to-government consultation for this project, or want to identify any issues or concerns that need to be addressed during the NHPA or NEPA review processes. We would also appreciate some notice if the Augustine Band of Mission Indians believes that the project lies outside your area of interest and you do not wish to consult or be contacted about this project in the future. You may informally contact us by phone, letter or email to let us know of your interest or preference for involvement in this proposed project. The BLM contact representatives for this project are:

John Kalish, Supervisor. Lands, Minerals & Recreation

Phone: 760-251-4849

Email: John Kalish@ca.blm.gov

Claude Kirby, Project Manager Phone: 760-251-4850

Email: Claude Kirby@ca.blm.gov

Rolla Queen, Heritage and Cultural Resources Program

Phone: 951-697-5386

Gail Acheson Field Manager Palm Springs and South Coast Field Office Bureau of Land Management 690 West Garnet Avenue, P.O. Box 581260 North Palm Springs, California 92258-1260

We look forward to hearing from and consulting with you on this project.

Sincerely,

Ading Gail Acheson
Field Manager



Palm Springs/South Coast Field Office 690 W. Garnet Avenue P.O. Box 581260 North Palm Springs, CA 92258 www.ca.blm.gov/palmsprings



In Reply Refer To: CACA-19705/8120 (CA660)P

OCT 2 4 2005

CERTIFIED MAIL - RETURN RECEIPT REQUESTED

Nora McDowell, Chairwoman Fort Mojave Tribal Council 500 Merriman Avenue Needles, CA 92363

Dear Chairwoman McDowell,

The Bureau of Land Management (BLM) recently informed you that we are currently evaluating three (3) similar, but separate, proposed electric power transmission system projects in California and Arizona that would variously include installation of new transmission lines, construction of new substations, and upgrades to existing substations. These three projects are referred to as the Blythe Energy Transmission Line Project, the Desert Southwest Transmission Line Project, and the Southern California Edison Devers to Palo Verde No. 2 Transmission Line Project (Proposed Project). Briefing papers for the three projects were also provided in the earlier notification. At this time, we would like to notify you that the BLM is beginning the initial scoping and public involvement phase for the Southern California Edison Devers to Palo Verde No. 2 Transmission Line Project. Attached for your reference are informational materials about the Proposed Project.

Southern California Edison Company (SCE) proposes to construct a new 230-mile, high-voltage electric transmission line between California and Arizona known as the Devers to Palo Verde No. 2 500 kilovolt (kV) transmission line. Operation of the proposed line would require that upgrades be made to certain existing SCE transmission facilities in California. The proposed line and transmission facility upgrades are known as the Devers to Palo Verde No. 2 Transmission Project (DPV2). DPV2 would be constructed within existing and new SCE transmission line rights-of-way. Construction of DPV2 would add transmission facilities necessary to import additional lower-cost electricity into California from the Southwest.

In addition to the construction of DPV2, related facilities would be constructed to enable safe and efficient system operations. These facilities include a system of compensation banks, improvements to existing substations, a new telecommunications site, and equipment and system upgrades.

The California Public Utilities Commission (CPUC) is the State lead agency for the preparation of the Environmental Impact Report (EIR) in compliance with the requirements of the California Environmental Quality Act (CEQA) (Public Resources Code Section 21000 et. seq.), CEQA implementing guidelines (California Code of Regulations [CCR] Title 14, Section 15000 et. seq.). BLM is the federal lead agency for the preparation of the Environmental Impact Statement (EIS) in compliance with the requirements of the National Environmental Policy Act (NEPA), the Council on Environmental Quality (CEQ) regulation for implementing NEPA (40 Code of Federal Regulations [CFR] 1500 – 1508), and the BLM NEPA guidance handbook (H-1790-1). A joint CPUC/BLM EIR/EIS is being prepared.

The purpose of this letter is to notify the Fort Mojave Tribal Council of the Proposed Project and to ask the tribe if it wishes to initiate government to government consultation regarding this project pursuant to the *Executive Memorandum of April 29, 1994*. BLM would value the participation of the tribe in identifying any issues or concerns that the tribe may have regarding this proposed project. BLM would be glad to meet with the tribe to brief you and to assist in identifying any issues or concerns. Please let us know if you need more information, would like to initiate formal government-to-government consultation for this project, or want to identify any issues or concerns that need to be addressed during the NHPA or NEPA review processes. We would also appreciate some notice if the Fort Mojave Tribal Council believes that the project lies outside your area of interest and you do not wish to consult or be contacted about this project in the future. You may informally contact us by phone, letter or email to let us know of your interest or preference for involvement in this proposed project. The BLM contact representatives for this project are:

John Kalish, Supervisor. Lands, Minerals & Recreation

Phone: 760-251-4849

Email: John Kalish@ca.blm.gov

Claude Kirby, Project Manager

Phone: 760-251-4850

Email: Claude Kirby@ca.blm.gov

Rolla Queen, Heritage and Cultural Resources Program

Phone: 951-697-5386

Gail Acheson Field Manager Palm Springs and South Coast Field Office Bureau of Land Management 690 West Garnet Avenue, P.O. Box 581260 North Palm Springs, California 92258-1260

We look forward to hearing from and consulting with you on this project.

Sincerely,

Elena Mi zeecz Actin Gail Acheson Jon Field Manager



Palm Springs/South Coast Field Office 690 W. Gamet Avenue P.O. Box 581260 North Palm Springs, CA 92258 www.ca.blm.gov/palmsprings



In Reply Refer To: CACA-19705/8120 (CA660)P

OCT 2 A 2005

CERTIFIED MAIL - RETURN RECEIPT REQUESTED

Dean Mike, Chairman Twenty-Nine Palms Band of Mission Indians 46-200 Harrison Place Coachella, CA 92236

Dear Chairman Mike,

The Bureau of Land Management (BLM) recently informed you that we are currently evaluating three (3) similar, but separate, proposed electric power transmission system projects in California and Arizona that would variously include installation of new transmission lines, construction of new substations, and upgrades to existing substations. These three projects are referred to as the Blythe Energy Transmission Line Project, the Desert Southwest Transmission Line Project, and the Southern California Edison Devers to Palo Verde No. 2 Transmission Line Project (Proposed Project). Briefing papers for the three projects were also provided in the earlier notification. At this time, we would like to notify you that the BLM is beginning the initial scoping and public involvement phase for the Southern California Edison Devers to Palo Verde No. 2 Transmission Line Project. Attached for your reference are informational materials about the Proposed Project.

Southern California Edison Company (SCE) proposes to construct a new 230-mile, high-voltage electric transmission line between California and Arizona known as the Devers to Palo Verde No. 2 500 kilovolt (kV) transmission line. Operation of the proposed line would require that upgrades be made to certain existing SCE transmission facilities in California. The proposed line and transmission facility upgrades are known as the Devers to Palo Verde No. 2 Transmission Project (DPV2). DPV2 would be constructed within existing and new SCE transmission line rights-of-way. Construction of DPV2 would add transmission facilities necessary to import additional lower-cost electricity into California from the Southwest.

In addition to the construction of DPV2, related facilities would be constructed to enable safe and efficient system operations. These facilities include a system of compensation banks, improvements to existing substations, a new telecommunications site, and equipment and system upgrades.

The California Public Utilities Commission (CPUC) is the State lead agency for the preparation of the Environmental Impact Report (EIR) in compliance with the requirements of the California Environmental Quality Act (CEQA) (Public Resources Code Section 21000 et. seq.), CEQA implementing guidelines (California Code of Regulations [CCR] Title 14, Section 15000 et. seq.). BLM is the federal lead agency for the preparation of the Environmental Impact Statement (EIS) in compliance with the requirements of the National Environmental Policy Act (NEPA), the Council on Environmental Quality (CEQ) regulation for implementing NEPA (40 Code of Federal Regulations [CFR] 1500 – 1508), and the BLM NEPA guidance handbook (H-1790-1). A joint CPUC/BLM EIR/EIS is being prepared.

The purpose of this letter is to notify the Twenty-Nine Palms Band of Mission Indians of the Proposed Project and to ask the tribe if it wishes to initiate government to government consultation regarding this project pursuant to the *Executive Memorandum of April 29, 1994*. BLM would value the participation of the tribe in identifying any issues or concerns that the tribe may have regarding this proposed project. BLM would be glad to meet with the tribe to brief you and to assist in identifying any issues or concerns. Please let us know if you need more information, would like to initiate formal government-to-government consultation for this project, or want to identify any issues or concerns that need to be addressed during the NHPA or NEPA review processes. We would also appreciate some notice if the Twenty-Nine Palms Band of Mission Indians believes that the project lies outside your area of interest and you do not wish to consult or be contacted about this project in the future. You may informally contact us by plione, letter or email to let us know of your interest or preference for involvement in this proposed project. The BLM contact representatives for this project are:

John Kalish, Supervisor. Lands, Minerals & Recreation

Phone: 760-251-4849

Email: John Kalish@ca.blm.gov

Claude Kirby, Project Manager

Phone: 760-251-4850

Email: Claude Kirby@ca.blm.gov

Rolla Queen, Heritage and Cultural Resources Program

Phone: 951-697-5386

Gail Acheson Field Manager Palm Springs and South Coast Field Office Bureau of Land Management 690 West Garnet Avenue, P.O. Box 581260 North Palm Springs, California 92258-1260

We look forward to hearing from and consulting with you on this project.

Sincerely,

Elena Min guez Acting Gail Acheson Jer Field Manager



Palm Springs/South Coast Field Office 690 W. Garnet Avenue P.O. Box 581260 North Palm Springs, CA 92258 www.ca.blm.gov/palmsprings



In Reply Refer To: CACA-19705/8120 (CA660)P

777 2 4 **733**5

CERTIFIED MAIL - RETURN RECEIPT REQUESTED

Richard Milanovich, Chairman Agua Caliente Band of Cahuilla Indians 600 East Tahquitz Canyon Way Palm Springs, CA 92262

Dear Chairman Milanovich,

The Bureau of Land Management (BLM) recently informed you that we are currently evaluating three (3) similar, but separate, proposed electric power transmission system projects in California and Arizona that would variously include installation of new transmission lines, construction of new substations, and upgrades to existing substations. These three projects are referred to as the Blythe Energy Transmission Line Project, the Desert Southwest Transmission Line Project, and the Southern California Edison Devers to Palo Verde No. 2 Transmission Line Project (Proposed Project). Briefing papers for the three projects were also provided in the earlier notification. At this time, we would like to notify you that the BLM is beginning the initial scoping and public involvement phase for the Southern California Edison Devers to Palo Verde No. 2 Transmission Line Project. Attached for your reference are informational materials about the Proposed Project.

Southern California Edison Company (SCE) proposes to construct a new 230-mile, high-voltage electric transmission line between California and Arizona known as the Devers to Palo Verde No. 2 500 kilovolt (kV) transmission line. Operation of the proposed line would require that upgrades be made to certain existing SCE transmission facilities in California. The proposed line and transmission facility upgrades are known as the Devers to Palo Verde No. 2 Transmission Project (DPV2). DPV2 would be constructed within existing and new SCE transmission line rights-of-way. Construction of DPV2 would add transmission facilities necessary to import additional lower-cost electricity into California from the Southwest.

In addition to the construction of DPV2, related facilities would be constructed to enable safe and efficient system operations. These facilities include a system of compensation banks, improvements to existing substations, a new telecommunications site, and equipment and system upgrades.

The California Public Utilities Commission (CPUC) is the State lead agency for the preparation of the Environmental Impact Report (EIR) in compliance with the requirements of the California Environmental Quality Act (CEQA) (Public Resources Code Section 21000 et. seq.), CEQA implementing guidelines (California Code of Regulations [CCR] Title 14, Section 15000 et. seq.). BLM is the federal lead agency for the preparation of the Environmental Impact Statement (EIS) in compliance with the requirements of the National Environmental Policy Act (NEPA), the Council on Environmental Quality (CEQ) regulation for implementing NEPA (40 Code of Federal Regulations [CFR] 1500 – 1508), and the BLM NEPA guidance handbook (H-1790-1). A joint CPUC/BLM EIR/EIS is being prepared.

The purpose of this letter is to notify the Agua Caliente Band of Cahuilla Indians of the Proposed Project and to ask the tribe if it wishes to initiate government to government consultation regarding this project pursuant to the *Executive Memorandum of April 29, 1994*. BLM would value the participation of the tribe in identifying any issues or concerns that the tribe may have regarding this proposed project. BLM would be glad to meet with the tribe to brief you and to assist in identifying any issues or concerns. Please let us know if you need more information, would like to initiate formal government-to-government consultation for this project, or want to identify any issues or concerns that need to be addressed during the NHPA or NEPA review processes. We would also appreciate some notice if the Agua Caliente Band of Cahuilla Indians believes that the project lies outside your area of interest and you do not wish to consult or be contacted about this project in the future. You may informally contact us by phone, letter or email to let us know of your interest or preference for involvement in this proposed project. The BLM contact representatives for this project are:

John Kalish, Supervisor. Lands, Minerals & Recreation

Phone: 760-251-4849

Email: John_Kalish@ca.blm.gov

Claude Kirby, Project Manager

Phone: 760-251-4850

Email: Claude Kirby@ca.blm.gov

Rolla Queen, Heritage and Cultural Resources Program

Phone: 951-697-5386

Gail Acheson Field Manager Palm Springs and South Coast Field Office Bureau of Land Management 690 West Garnet Avenue, P.O. Box 581260 North Palm Springs, California 92258-1260

We look forward to hearing from and consulting with you on this project.

Sincerely,

Slera Mi zelg ing Gail Acheson Field Manager



Palm Springs/South Coast Field Office 690 W. Gamet Avenue P.O. Box 581260 North Palm Springs, CA 92258 www.ca.blm.gov/palmsprings



In Reply Refer To: CACA-19705/8120 (CA660)P

OCT 2 4 2005

CERTIFIED MAIL - RETURN RECEIPT REQUESTED

Richard Narcia, Governor Gila River Indian Community Council P.O. Box 97 Sacaton, AZ 85247

Dear Governor Narcia,

The Bureau of Land Management (BLM) recently informed you that we are currently evaluating three (3) similar, but separate, proposed electric power transmission system projects in California and Arizona that would variously include installation of new transmission lines, construction of new substations, and upgrades to existing substations. These three projects are referred to as the Blythe Energy Transmission Line Project, the Desert Southwest Transmission Line Project, and the Southern California Edison Devers to Palo Verde No. 2 Transmission Line Project (Proposed Project). Briefing papers for the three projects were also provided in the earlier notification. At this time, we would like to notify you that the BLM is beginning the initial scoping and public involvement phase for the Southern California Edison Devers to Palo Verde No. 2 Transmission Line Project. Attached for your reference are informational materials about the Proposed Project.

Southern California Edison Company (SCE) proposes to construct a new 230-mile, high-voltage electric transmission line between California and Arizona known as the Devers to Palo Verde No. 2 500 kilovolt (kV) transmission line. Operation of the proposed line would require that upgrades be made to certain existing SCE transmission facilities in California. The proposed line and transmission facility upgrades are known as the Devers to Palo Verde No. 2 Transmission Project (DPV2). DPV2 would be constructed within existing and new SCE transmission line rights-of-way. Construction of DPV2 would add transmission facilities necessary to import additional lower-cost electricity into California from the Southwest.

In addition to the construction of DPV2, related facilities would be constructed to enable safe and efficient system operations. These facilities include a system of compensation banks, improvements to existing substations, a new telecommunications site, and equipment and system upgrades.

The California Public Utilities Commission (CPUC) is the State lead agency for the preparation of the Environmental Impact Report (EIR) in compliance with the requirements of the California Environmental Quality Act (CEQA) (Public Resources Code Section 21000 et. seq.), CEQA implementing guidelines (California Code of Regulations [CCR] Title 14, Section 15000 et. seq.). BLM is the federal lead agency for the preparation of the Environmental Impact Statement (EIS) in compliance with the requirements of the National Environmental Policy Act (NEPA), the Council on Environmental Quality (CEQ) regulation for implementing NEPA (40 Code of Federal Regulations [CFR] 1500 – 1508), and the BLM NEPA guidance handbook (H-1790-1). A joint CPUC/BLM EIR/EIS is being prepared.

The purpose of this letter is to notify the Gila River Indian Community Council of the Proposed Project and to ask the tribe if it wishes to initiate government to government consultation regarding this project pursuant to the *Executive Memorandum of April 29, 1994*. BLM would value the participation of the tribe in identifying any issues or concerns that the tribe may have regarding this proposed project. BLM would be glad to meet with the tribe to brief you and to assist in identifying any issues or concerns. Please let us know if you need more information, would like to initiate formal government-to-government consultation for this project, or want to identify any issues or concerns that need to be addressed during the NHPA or NEPA review processes. We would also appreciate some notice if the Gila River Indian Community Council believes that the project lies outside your area of interest and you do not wish to consult or be contacted about this project in the future. You may informally contact us by phone, letter or email to let us know of your interest or preference for involvement in this proposed project. The BLM contact representatives for this project are:

John Kalish, Supervisor. Lands, Minerals & Recreation

Phone: 760-251-4849

Email: John Kalish@ca.blm.gov

Claude Kirby, Project Manager Phone: 760-251-4850

Email: Claude Kirby@ca.blm.gov

Rolla Queen, Heritage and Cultural Resources Program

Phone: 951-697-5386

Gail Acheson Field Manager Palm Springs and South Coast Field Office Bureau of Land Management 690 West Garnet Avenue, P.O. Box 581260 North Palm Springs, California 92258-1260

We look forward to hearing from and consulting with you on this project.

Sincerely,

Slena Miguey

ing Gail Acheson

Field Manager



Palm Springs/South Coast Field Office 690 W. Garnet Avenue P.O. Box 581260 North Palm Springs, CA 92258 www.ca.blm.gov/palmsprings



In Reply Refer To: CACA-19705/8120 (CA660)P

OCT 2 4 2005

CERTIFIED MAIL - RETURN RECEIPT REQUESTED

Joni Ramos, President Salt River Pima-Maricopa Indian Community Council 10005 East Osborn Road Scottsdale, AZ 85256

Dear President Ramos,

The Bureau of Land Management (BLM) recently informed you that we are currently evaluating three (3) similar, but separate, proposed electric power transmission system projects in California and Arizona that would variously include installation of new transmission lines, construction of new substations, and upgrades to existing substations. These three projects are referred to as the Blythe Energy Transmission Line Project, the Desert Southwest Transmission Line Project, and the Southern California Edison Devers to Palo Verde No. 2 Transmission Line Project (Proposed Project). Briefing papers for the three projects were also provided in the earlier notification. At this time, we would like to notify you that the BLM is beginning the initial scoping and public involvement phase for the Southern California Edison Devers to Palo Verde No. 2 Transmission Line Project. Attached for your reference are informational materials about the Proposed Project.

Southern California Edison Company (SCE) proposes to construct a new 230-mile, high-voltage electric transmission line between California and Arizona known as the Devers to Palo Verde No. 2 500 kilovolt (kV) transmission line. Operation of the proposed line would require that upgrades be made to certain existing SCE transmission facilities in California. The proposed line and transmission facility upgrades are known as the Devers to Palo Verde No. 2 Transmission Project (DPV2). DPV2 would be constructed within existing and new SCE transmission line rights-of-way. Construction of DPV2 would add transmission facilities necessary to import additional lower-cost electricity into California from the Southwest.

In addition to the construction of DPV2, related facilities would be constructed to enable safe and efficient system operations. These facilities include a system of compensation banks, improvements to existing substations, a new telecommunications site, and equipment and system upgrades.

The California Public Utilities Commission (CPUC) is the State lead agency for the preparation of the Environmental Impact Report (EIR) in compliance with the requirements of the California Environmental Quality Act (CEQA) (Public Resources Code Section 21000 et. seq.), CEQA implementing guidelines (California Code of Regulations [CCR] Title 14, Section 15000 et. seq.). BLM is the federal lead agency for the preparation of the Environmental Impact Statement (EIS) in compliance with the requirements of the National Environmental Policy Act (NEPA), the Council on Environmental Quality (CEQ) regulation for implementing NEPA (40 Code of Federal Regulations [CFR] 1500 – 1508), and the BLM NEPA guidance handbook (H-1790-1). A joint CPUC/BLM EIR/EIS is being prepared.

The purpose of this letter is to notify the Salt River Pima-Maricopa Indian Community Council of the Proposed Project and to ask the tribe if it wishes to initiate government to government consultation regarding this project pursuant to the *Executive Memorandum of April 29, 1994*. BLM would value the participation of the tribe in identifying any issues or concerns that the tribe may have regarding this proposed project. BLM would be glad to meet with the tribe to brief you and to assist in identifying any issues or concerns. Please let us know if you need more information, would like to initiate formal government-to-government consultation for this project, or want to identify any issues or concerns that need to be addressed during the NHPA or NEPA review processes. We would also appreciate some notice if the Salt River Pima-Maricopa Indian Community Council believes that the project lies outside your area of interest and you do not wish to consult or be contacted about this project in the future. You may informally contact us by phone, letter or email to let us know of your interest or preference for involvement in this proposed project. The BLM contact representatives for this project are:

John Kalish, Supervisor. Lands, Minerals & Recreation

Phone: 760-251-4849

Email: John Kalish@ca.blm.gov

Claude Kirby, Project Manager

Phone: 760-251-4850

Email: Claude Kirby@ca.blm.gov

Rolla Queen, Heritage and Cultural Resources Program

Phone: 951-697-5386

Gail Acheson Field Manager Palm Springs and South Coast Field Office Bureau of Land Management 690 West Garnet Avenue, P.O. Box 581260 North Palm Springs, California 92258-1260

We look forward to hearing from and consulting with you on this project.

Sincerely,

Elina Min greey

Gail Acheson

Field Manager



Palm Springs/South Coast Field Office 690 W. Garnet Avenue P.O. Box 581260 North Palm Springs, CA 92258 www.ca.blm.gov/palmsprings



In Reply Refer To: CACA-19705/8120 (CA660)P

OCT 2 4 2005

CERTIFIED MAIL - RETURN RECEIPT REQUESTED

Jerome Salgado, Sr., Chairman Cahuilla Band of Mission Indians P.O. Box 391760 Anza, CA 92539-1760

Dear Chairman Salgado,

The Bureau of Land Management (BLM) recently informed you that we are currently evaluating three (3) similar, but separate, proposed electric power transmission system projects in California and Arizona that would variously include installation of new transmission lines, construction of new substations, and upgrades to existing substations. These three projects are referred to as the Blythe Energy Transmission Line Project, the Desert Southwest Transmission Line Project, and the Southern California Edison Devers to Palo Verde No. 2 Transmission Line Project (Proposed Project). Briefing papers for the three projects were also provided in the earlier notification. At this time, we would like to notify you that the BLM is beginning the initial scoping and public involvement phase for the Southern California Edison Devers to Palo Verde No. 2 Transmission Line Project. Attached for your reference are informational materials about the Proposed Project.

Southern California Edison Company (SCE) proposes to construct a new 230-mile, high-voltage electric transmission line between California and Arizona known as the Devers to Palo Verde No. 2 500 kilovolt (kV) transmission line. Operation of the proposed line would require that upgrades be made to certain existing SCE transmission facilities in California. The proposed line and transmission facility upgrades are known as the Devers to Palo Verde No. 2 Transmission Project (DPV2). DPV2 would be constructed within existing and new SCE transmission line rights-of-way. Construction of DPV2 would add transmission facilities necessary to import additional lower-cost electricity into California from the Southwest.

In addition to the construction of DPV2, related facilities would be constructed to enable safe and efficient system operations. These facilities include a system of compensation banks, improvements to existing substations, a new telecommunications site, and equipment and system upgrades.

The California Public Utilities Commission (CPUC) is the State lead agency for the preparation of the Environmental Impact Report (EIR) in compliance with the requirements of the California Environmental Quality Act (CEQA) (Public Resources Code Section 21000 et. seq.), CEQA implementing guidelines (California Code of Regulations [CCR] Title 14, Section 15000 et. seq.). BLM is the federal lead agency for the preparation of the Environmental Impact Statement (EIS) in compliance with the requirements of the National Environmental Policy Act (NEPA), the Council on Environmental Quality (CEQ) regulation for implementing NEPA (40 Code of Federal Regulations [CFR] 1500 – 1508), and the BLM NEPA guidance handbook (H-1790-1). A joint CPUC/BLM EIR/EIS is being prepared.

The purpose of this letter is to notify the Cahuilla Band of Mission Indians of the Proposed Project and to ask the tribe if it wishes to initiate government to government consultation regarding this project pursuant to the *Executive Memorandum of April 29, 1994*. BLM would value the participation of the tribe in identifying any issues or concerns that the tribe may have regarding this proposed project. BLM would be glad to meet with the tribe to brief you and to assist in identifying any issues or concerns. Please let us know if you need more information, would like to initiate formal government-to-government consultation for this project, or want to identify any issues or concerns that need to be addressed during the NHPA or NEPA review processes. We would also appreciate some notice if the Cahuilla Band of Mission Indians believes that the project lies outside your area of interest and you do not wish to consult or be contacted about this project in the future. You may informally contact us by phone, letter or email to let us know of your interest or preference for involvement in this proposed project. The BLM contact representatives for this project are:

John Kalish, Supervisor. Lands, Minerals & Recreation

Phone: 760-251-4849

Email: John Kalish@ca.blm.gov

Claude Kirby, Project Manager

Phone: 760-251-4850

Email: Claude Kirby@ca.blm.gov

Rolla Queen, Heritage and Cultural Resources Program

Phone: 951-697-5386

Gail Acheson Field Manager Palm Springs and South Coast Field Office Bureau of Land Management 690 West Garnet Avenue, P.O. Box 581260 North Palm Springs, California 92258-1260

We look forward to hearing from and consulting with you on this project.

Sincerely,

Elma Minguez Acting Gail Acheson for Field Manager



Palm Springs/South Coast Field Office 690 W. Garnet Avenue P.O. Box 581260 North Palm Springs, CA 92258 www.ca.blm.gov/palmsprings



In Reply Refer To: CACA-19705/8120 (CA660)P

OCT 2 4 2005

CERTIFIED MAIL - RETURN RECEIPT REQUESTED

Robert Salgado, Sr., Spokesman Soboba Band of Luiseno Indians P.O. Box 487 San Jacinto, CA 92581

Dear Spokesman Salgado,

The Bureau of Land Management (BLM) recently informed you that we are currently evaluating three (3) similar, but separate, proposed electric power transmission system projects in California and Arizona that would variously include installation of new transmission lines, construction of new substations, and upgrades to existing substations. These three projects are referred to as the Blythe Energy Transmission Line Project, the Desert Southwest Transmission Line Project, and the Southern California Edison Devers to Palo Verde No. 2 Transmission Line Project (Proposed Project). Briefing papers for the three projects were also provided in the earlier notification. At this time, we would like to notify you that the BLM is beginning the initial scoping and public involvement phase for the Southern California Edison Devers to Palo Verde No. 2 Transmission Line Project. Attached for your reference are informational materials about the Proposed Project.

Southern California Edison Company (SCE) proposes to construct a new 230-mile, high-voltage electric transmission line between California and Arizona known as the Devers to Palo Verde No. 2 500 kilovolt (kV) transmission line. Operation of the proposed line would require that upgrades be made to certain existing SCE transmission facilities in California. The proposed line and transmission facility upgrades are known as the Devers to Palo Verde No. 2 Transmission Project (DPV2). DPV2 would be constructed within existing and new SCE transmission line rights-of-way. Construction of DPV2 would add transmission facilities necessary to import additional lower-cost electricity into California from the Southwest.

In addition to the construction of DPV2, related facilities would be constructed to enable safe and efficient system operations. These facilities include a system of compensation banks, improvements to existing substations, a new telecommunications site, and equipment and system upgrades.

The California Public Utilities Commission (CPUC) is the State lead agency for the preparation of the Environmental Impact Report (EIR) in compliance with the requirements of the California Environmental Quality Act (CEQA) (Public Resources Code Section 21000 et. seq.), CEQA implementing guidelines (California Code of Regulations [CCR] Title 14, Section 15000 et. seq.). BLM is the federal lead agency for the preparation of the Environmental Impact Statement (EIS) in compliance with the requirements of the National Environmental Policy Act (NEPA), the Council on Environmental Quality (CEQ) regulation for implementing NEPA (40 Code of Federal Regulations [CFR] 1500 – 1508), and the BLM NEPA guidance handbook (H-1790-1). A joint CPUC/BLM EIR/EIS is being prepared.

The purpose of this letter is to notify the Soboba Band of Luiseno Indians of the Proposed Project and to ask the tribe if it wishes to initiate government to government consultation regarding this project pursuant to the *Executive Memorandum of April 29, 1994*. BLM would value the participation of the tribe in identifying any issues or concerns that the tribe may have regarding this proposed project. BLM would be glad to meet with the tribe to brief you and to assist in identifying any issues or concerns. Please let us know if you need more information, would like to initiate formal government-to-government consultation for this project, or want to identify any issues or concerns that need to be addressed during the NHPA or NEPA review processes. We would also appreciate some notice if the Soboba Band of Luiseno Indians believes that the project lies outside your area of interest and you do not wish to consult or be contacted about this project in the future. You may informally contact us by phone, letter or email to let us know of your interest or preference for involvement in this proposed project. The BLM contact representatives for this project are:

John Kalish, Supervisor. Lands, Minerals & Recreation

Phone: 760-251-4849

Email: John_Kalish@ca.blm.gov

Claude Kirby, Project Manager

Phone: 760-251-4850

Email: Claude Kirby@ca.blm.gov

Rolla Queen, Heritage and Cultural Resources Program

Phone: 951-697-5386

Gail Acheson Field Manager Palm Springs and South Coast Field Office Bureau of Land Management 690 West Garnet Avenue, P.O. Box 581260 North Palm Springs, California 92258-1260

We look forward to hearing from and consulting with you on this project.

Sincerely,

Elena Minguez Acting Gail Acheson Field Manager



Palm Springs/South Coast Field Office 690 W. Garnet Avenue P.O. Box 581260 North Palm Springs, CA 92258 www.ca.blm.gov/palmsprings



In Reply Refer To: CACA-19705/8120 (CA660)P

OCT 2 & 2005

CERTIFIED MAIL - RETURN RECEIPT REQUESTED

Vivian Saunders, Chairwoman Tohono O'odham Nation P.O. Box 837 Sells, AZ 85634

Dear Chairwoman Saunders,

The Bureau of Land Management (BLM) recently informed you that we are currently evaluating three (3) similar, but separate, proposed electric power transmission system projects in California and Arizona that would variously include installation of new transmission lines, construction of new substations, and upgrades to existing substations. These three projects are referred to as the Blythe Energy Transmission Line Project, the Desert Southwest Transmission Line Project, and the Southern California Edison Devers to Palo Verde No. 2 Transmission Line Project (Proposed Project). Briefing papers for the three projects were also provided in the earlier notification. At this time, we would like to notify you that the BLM is beginning the initial scoping and public involvement phase for the Southern California Edison Devers to Palo Verde No. 2 Transmission Line Project. Attached for your reference are informational materials about the Proposed Project.

Southern California Edison Company (SCE) proposes to construct a new 230-mile, high-voltage electric transmission line between California and Arizona known as the Devers to Palo Verde No. 2 500 kilovolt (kV) transmission line. Operation of the proposed line would require that upgrades be made to certain existing SCE transmission facilities in California. The proposed line and transmission facility upgrades are known as the Devers to Palo Verde No. 2 Transmission Project (DPV2). DPV2 would be constructed within existing and new SCE transmission line rights-of-way. Construction of DPV2 would add transmission facilities necessary to import additional lower-cost electricity into California from the Southwest.

In addition to the construction of DPV2, related facilities would be constructed to enable safe and efficient system operations. These facilities include a system of compensation banks, improvements to existing substations, a new telecommunications site, and equipment and system upgrades.

The California Public Utilities Commission (CPUC) is the State lead agency for the preparation of the Environmental Impact Report (EIR) in compliance with the requirements of the California Environmental Quality Act (CEQA) (Public Resources Code Section 21000 et. seq.), CEQA implementing guidelines (California Code of Regulations [CCR] Title 14, Section 15000 et. seq.). BLM is the federal lead agency for the preparation of the Environmental Impact Statement (EIS) in compliance with the requirements of the National Environmental Policy Act (NEPA), the Council on Environmental Quality (CEQ) regulation for implementing NEPA (40 Code of Federal Regulations [CFR] 1500 – 1508), and the BLM NEPA guidance handbook (H-1790-1). A joint CPUC/BLM EIR/EIS is being prepared.

The purpose of this letter is to notify the Tohono O'odham Nation of the Proposed Project and to ask the tribe if it wishes to initiate government to government consultation regarding this project pursuant to the *Executive Memorandum of April 29, 1994*. BLM would value the participation of the tribe in identifying any issues or concerns that the tribe may have regarding this proposed project. BLM would be glad to meet with the tribe to brief you and to assist in identifying any issues or concerns. Please let us know if you need more information, would like to initiate formal government-to-government consultation for this project, or want to identify any issues or concerns that need to be addressed during the NHPA or NEPA review processes. We would also appreciate some notice if the Tohono O'odham Nation believes that the project lies outside your area of interest and you do not wish to consult or be contacted about this project in the future. You may informally contact us by phone, letter or email to let us know of your interest or preference for involvement in this proposed project. The BLM contact representatives for this project are:

John Kalish, Supervisor. Lands, Minerals & Recreation

Phone: 760-251-4849

Email: John Kalish@ca.blm.gov

Claude Kirby, Project Manager

Phone: 760-251-4850

Email: Claude Kirby@ca.blm.gov

Rolla Queen, Heritage and Cultural Resources Program

Phone: 951-697-5386

Gail Acheson Field Manager Palm Springs and South Coast Field Office Bureau of Land Management 690 West Garnet Avenue, P.O. Box 581260 North Palm Springs, California 92258-1260

We look forward to hearing from and consulting with you on this project.

Sincerely,

Acting Gail Acheson for Field Manager



Palm Springs/South Coast Field Office 690 W. Garnet Avenue P.O. Box 581260 North Palm Springs, CA 92258 www.ca.blm.gov/palmsprings



In Reply Refer To: CACA-19705/8120 (CA660)P

OCT 2 4 200

CERTIFIED MAIL - RETURN RECEIPT REQUESTED

Wayne Taylor, Jr., Chairman The Hopi Tribe P.O. Box 123 Kykotsmovi, AZ 86039

Dear Chairman Taylor,

The Bureau of Land Management (BLM) recently informed you that we are currently evaluating three (3) similar, but separate, proposed electric power transmission system projects in California and Arizona that would variously include installation of new transmission lines, construction of new substations, and upgrades to existing substations. These three projects are referred to as the Blythe Energy Transmission Line Project, the Desert Southwest Transmission Line Project, and the Southern California Edison Devers to Palo Verde No. 2 Transmission Line Project (Proposed Project). Briefing papers for the three projects were also provided in the earlier notification. At this time, we would like to notify you that the BLM is beginning the initial scoping and public involvement phase for the Southern California Edison Devers to Palo Verde No. 2 Transmission Line Project. Attached for your reference are informational materials about the Proposed Project.

Southern California Edison Company (SCE) proposes to construct a new 230-mile, high-voltage electric transmission line between California and Arizona known as the Devers to Palo Verde No. 2 500 kilovolt (kV) transmission line. Operation of the proposed line would require that upgrades be made to certain existing SCE transmission facilities in California. The proposed line and transmission facility upgrades are known as the Devers to Palo Verde No. 2 Transmission Project (DPV2). DPV2 would be constructed within existing and new SCE transmission line rights-of-way. Construction of DPV2 would add transmission facilities necessary to import additional lower-cost electricity into California from the Southwest.

In addition to the construction of DPV2, related facilities would be constructed to enable safe and efficient system operations. These facilities include a system of compensation banks, improvements to existing substations, a new telecommunications site, and equipment and system upgrades.

The California Public Utilities Commission (CPUC) is the State lead agency for the preparation of the Environmental Impact Report (EIR) in compliance with the requirements of the California Environmental Quality Act (CEQA) (Public Resources Code Section 21000 et. seq.), CEQA implementing guidelines (California Code of Regulations [CCR] Title 14, Section 15000 et. seq.). BLM is the federal lead agency for the preparation of the Environmental Impact Statement (EIS) in compliance with the requirements of the National Environmental Policy Act (NEPA), the Council on Environmental Quality (CEQ) regulation for implementing NEPA (40 Code of Federal Regulations [CFR] 1500 – 1508), and the BLM NEPA guidance handbook (H-1790-1). A joint CPUC/BLM EIR/EIS is being prepared.

The purpose of this letter is to notify the The Hopi Tribe of the Proposed Project and to ask the tribe if it wishes to initiate government to government consultation regarding this project pursuant to the *Executive Memorandum of April 29, 1994*. BLM would value the participation of the tribe in identifying any issues or concerns that the tribe may have regarding this proposed project. BLM would be glad to meet with the tribe to brief you and to assist in identifying any issues or concerns. Please let us know if you need more information, would like to initiate formal government-to-government consultation for this project, or want to identify any issues or concerns that need to be addressed during the NHPA or NEPA review processes. We would also appreciate some notice if the The Hopi Tribe believes that the project lies outside your area of interest and you do not wish to consult or be contacted about this project in the future. You may informally contact us by phone, letter or email to let us know of your interest or preference for involvement in this proposed project. The BLM contact representatives for this project are:

John Kalish, Supervisor. Lands, Minerals & Recreation

Phone: 760-251-4849

Email: John Kalish@ca.blm.gov

Claude Kirby, Project Manager Phone: 760-251-4850

Email: Claude Kirby@ca.blm.gov

Rolla Queen, Heritage and Cultural Resources Program

Phone: 951-697-5386

Gail Acheson Field Manager Palm Springs and South Coast Field Office Bureau of Land Management 690 West Garnet Avenue, P.O. Box 581260 North Palm Springs, California 92258-1260

We look forward to hearing from and consulting with you on this project.

Sincerely,

Elena Minguez Acting Gail Acheson Field Manager



Palm Springs/South Coast Field Office 690 W. Garnet Avenue P.O. Box 581260 North Palm Springs, CA 92258 www.ca.blm.gov/palmsprings



In Reply Refer To: CACA-19705/8120 (CA660)P

DET 2 4 200

CERTIFIED MAIL - RETURN RECEIPT REQUESTED

Rex Tilousi, Chairman Havasupai Tribe P.O. Box 10 Supai, AZ 86435

Dear Chairman Tilousi,

The Bureau of Land Management (BLM) recently informed you that we are currently evaluating three (3) similar, but separate, proposed electric power transmission system projects in California and Arizona that would variously include installation of new transmission lines, construction of new substations, and upgrades to existing substations. These three projects are referred to as the Blythe Energy Transmission Line Project, the Desert Southwest Transmission Line Project, and the Southern California Edison Devers to Palo Verde No. 2 Transmission Line Project (Proposed Project). Briefing papers for the three projects were also provided in the earlier notification. At this time, we would like to notify you that the BLM is beginning the initial scoping and public involvement phase for the Southern California Edison Devers to Palo Verde No. 2 Transmission Line Project. Attached for your reference are informational materials about the Proposed Project.

Southern California Edison Company (SCE) proposes to construct a new 230-mile, high-voltage electric transmission line between California and Arizona known as the Devers to Palo Verde No. 2 500 kilovolt (kV) transmission line. Operation of the proposed line would require that upgrades be made to certain existing SCE transmission facilities in California. The proposed line and transmission facility upgrades are known as the Devers to Palo Verde No. 2 Transmission Project (DPV2). DPV2 would be constructed within existing and new SCE transmission line rights-of-way. Construction of DPV2 would add transmission facilities necessary to import additional lower-cost electricity into California from the Southwest.

In addition to the construction of DPV2, related facilities would be constructed to enable safe and efficient system operations. These facilities include a system of compensation banks, improvements to existing substations, a new telecommunications site, and equipment and system upgrades.

The California Public Utilities Commission (CPUC) is the State lead agency for the preparation of the Environmental Impact Report (EIR) in compliance with the requirements of the California Environmental Quality Act (CEQA) (Public Resources Code Section 21000 et. seq.), CEQA implementing guidelines (California Code of Regulations [CCR] Title 14, Section 15000 et. seq.). BLM is the federal lead agency for the preparation of the Environmental Impact Statement (EIS) in compliance with the requirements of the National Environmental Policy Act (NEPA), the Council on Environmental Quality (CEQ) regulation for implementing NEPA (40 Code of Federal Regulations [CFR] 1500 – 1508), and the BLM NEPA guidance handbook (H-1790-1). A joint CPUC/BLM EIR/EIS is being prepared.

The purpose of this letter is to notify the Havasupai Tribe of the Proposed Project and to ask the tribe if it wishes to initiate government to government consultation regarding this project pursuant to the *Executive Memorandum of April 29, 1994*. BLM would value the participation of the tribe in identifying any issues or concerns that the tribe may have regarding this proposed project. BLM would be glad to meet with the tribe to brief you and to assist in identifying any issues or concerns. Please let us know if you need more information, would like to initiate formal government-to-government consultation for this project, or want to identify any issues or concerns that need to be addressed during the NHPA or NEPA review processes. We would also appreciate some notice if the Havasupai Tribe believes that the project lies outside your area of interest and you do not wish to consult or be contacted about this project in the future. You may informally contact us by phone, letter or email to let us know of your interest or preference for involvement in this proposed project. The BLM contact representatives for this project are:

John Kalish, Supervisor. Lands, Minerals & Recreation

Phone: 760-251-4849

Email: John_Kalish@ca.blm.gov

Claude Kirby, Project Manager Phone: 760-251-4850

Email: Claude Kirby@ca.blm.gov

Rolla Queen, Heritage and Cultural Resources Program

Phone: 951-697-5386

If you have written information or comments you would like to share, please send them to:

Gail Acheson Field Manager Palm Springs and South Coast Field Office Bureau of Land Management 690 West Garnet Avenue, P.O. Box 581260 North Palm Springs, California 92258-1260

We look forward to hearing from and consulting with you on this project.

Sincerely,

Elena Min Zuez ching Gail Acheson for Field Manager

V

Attachments



United States Department of the Interior BUREAU OF LAND MANAGEMENT



Palm Springs/South Coast Field Office 690 W. Gamet Avenue P.O. Box 581260 North Palm Springs, CA 92258 www.ca.blm.gov/palmsprings

In Reply Refer To: CACA-19705/8120 (CA660)P

OCT 2 4 2005

CERTIFIED MAIL - RETURN RECEIPT REQUESTED

Raymond Torres, Chairman Torres-Martinez Desert Cahuilla Indians P.O. Box 1160 Thermal, CA 92274

Dear Chairman Torres,

The Bureau of Land Management (BLM) recently informed you that we are currently evaluating three (3) similar, but separate, proposed electric power transmission system projects in California and Arizona that would variously include installation of new transmission lines, construction of new substations, and upgrades to existing substations. These three projects are referred to as the Blythe Energy Transmission Line Project, the Desert Southwest Transmission Line Project, and the Southern California Edison Devers to Palo Verde No. 2 Transmission Line Project (Proposed Project). Briefing papers for the three projects were also provided in the earlier notification. At this time, we would like to notify you that the BLM is beginning the initial scoping and public involvement phase for the Southern California Edison Devers to Palo Verde No. 2 Transmission Line Project. Attached for your reference are informational materials about the Proposed Project.

Southern California Edison Company (SCE) proposes to construct a new 230-mile, high-voltage electric transmission line between California and Arizona known as the Devers to Palo Verde No. 2 500 kilovolt (kV) transmission line. Operation of the proposed line would require that upgrades be made to certain existing SCE transmission facilities in California. The proposed line and transmission facility upgrades are known as the Devers to Palo Verde No. 2 Transmission Project (DPV2). DPV2 would be constructed within existing and new SCE transmission line rights-of-way. Construction of DPV2 would add transmission facilities necessary to import additional lower-cost electricity into California from the Southwest.

DPV2 would be constructed from SCE's Devers Substation (Devers) located near Palm Springs, California to the Harquahala Generating Station (Harquahala), located near the Palo Verde Nuclear Generating Station (PVNGS) west of Phoenix, Arizona. The proposed line would extend for 230 miles, of which 102 miles are located in Arizona and 128 miles are located in California. The majority of the DPV2 route would parallel SCE's existing Devers to Palo Verde No. 1 (DPV1) 500kV transmission line. Upgrades to SCE's existing 230kV transmission system

between Devers and SCE's Vista Substation in the City of Grand Terrace, California, and the San Bernardino Substation in the City of Redlands, California, would include removal of some single-circuit 230kV lines, construction of new double-circuit lines, and reconductoring and modification of some lines.

In addition to the construction of DPV2, related facilities would be constructed to enable safe and efficient system operations. These facilities include a system of compensation banks, improvements to existing substations, a new telecommunications site, and equipment and system upgrades.

The California Public Utilities Commission (CPUC) is the State lead agency for the preparation of the Environmental Impact Report (EIR) in compliance with the requirements of the California Environmental Quality Act (CEQA) (Public Resources Code Section 21000 et. seq.), CEQA implementing guidelines (California Code of Regulations [CCR] Title 14, Section 15000 et. seq.). BLM is the federal lead agency for the preparation of the Environmental Impact Statement (EIS) in compliance with the requirements of the National Environmental Policy Act (NEPA), the Council on Environmental Quality (CEQ) regulation for implementing NEPA (40 Code of Federal Regulations [CFR] 1500 – 1508), and the BLM NEPA guidance handbook (H-1790-1). A joint CPUC/BLM EIR/EIS is being prepared.

The purpose of this letter is to notify the Torres-Martinez Desert Cahuilla Indians of the Proposed Project and to ask the tribe if it wishes to initiate government to government consultation regarding this project pursuant to the *Executive Memorandum of April 29, 1994*. BLM would value the participation of the tribe in identifying any issues or concerns that the tribe may have regarding this proposed project. BLM would be glad to meet with the tribe to brief you and to assist in identifying any issues or concerns. Please let us know if you need more information, would like to initiate formal government-to-government consultation for this project, or want to identify any issues or concerns that need to be addressed during the NHPA or NEPA review processes. We would also appreciate some notice if the Torres-Martinez Desert Cahuilla Indians believes that the project lies outside your area of interest and you do not wish to consult or be contacted about this project in the future. You may informally contact us by phone, letter or email to let us know of your interest or preference for involvement in this proposed project. The BLM contact representatives for this project are:

John Kalish, Supervisor. Lands, Minerals & Recreation

Phone: 760-251-4849

Email: John Kalish@ca.blm.gov

Claude Kirby, Project Manager

Phone: 760-251-4850

Email: Claude Kirby@ca.blm.gov

Rolla Queen, Heritage and Cultural Resources Program

Phone: 951-697-5386

Email: Rolla Queen@ca.blm.gov

If you have written information or comments you would like to share, please send them to:

Gail Acheson Field Manager Palm Springs and South Coast Field Office Bureau of Land Management 690 West Garnet Avenue, P.O. Box 581260 North Palm Springs, California 92258-1260

We look forward to hearing from and consulting with you on this project.

Sincerely,

Acting Gail Acheson der Field Manager

Attachments



United States Department of the Interior BUREAU OF LAND MANAGEMENT

Palm Springs/South Coast Field Office 690 W. Garnet Avenue P.O. Box 581260 North Palm Springs, CA 92258 www.ca.blm.gov/palmsprings



In Reply Refer To: CACA-19705/8120 (CA660)P

CERTIFIED MAIL - RETURN RECEIPT REQUESTED

OCT 2 4 2005

Charles Vaughan, Chairman Hualapai Indian Tribe P.O. Box 179 Peach Springs, AZ 86434

Dear Chairman Vaughan,

The Bureau of Land Management (BLM) recently informed you that we are currently evaluating three (3) similar, but separate, proposed electric power transmission system projects in California and Arizona that would variously include installation of new transmission lines, construction of new substations, and upgrades to existing substations. These three projects are referred to as the Blythe Energy Transmission Line Project, the Desert Southwest Transmission Line Project, and the Southern California Edison Devers to Palo Verde No. 2 Transmission Line Project (Proposed Project). Briefing papers for the three projects were also provided in the earlier notification. At this time, we would like to notify you that the BLM is beginning the initial scoping and public involvement phase for the Southern California Edison Devers to Palo Verde No. 2 Transmission Line Project. Attached for your reference are informational materials about the Proposed Project.

Southern California Edison Company (SCE) proposes to construct a new 230-mile, high-voltage electric transmission line between California and Arizona known as the Devers to Palo Verde No. 2 500 kilovolt (kV) transmission line. Operation of the proposed line would require that upgrades be made to certain existing SCE transmission facilities in California. The proposed line and transmission facility upgrades are known as the Devers to Palo Verde No. 2 Transmission Project (DPV2). DPV2 would be constructed within existing and new SCE transmission line rights-of-way. Construction of DPV2 would add transmission facilities necessary to import additional lower-cost electricity into California from the Southwest.

DPV2 would be constructed from SCE's Devers Substation (Devers) located near Palm Springs, California to the Harquahala Generating Station (Harquahala), located near the Palo Verde Nuclear Generating Station (PVNGS) west of Phoenix, Arizona. The proposed line would extend for 230 miles, of which 102 miles are located in Arizona and 128 miles are located in California. The majority of the DPV2 route would parallel SCE's existing Devers to Palo Verde No. 1 (DPV1) 500kV transmission line. Upgrades to SCE's existing 230kV transmission system

between Devers and SCE's Vista Substation in the City of Grand Terrace, California, and the San Bernardino Substation in the City of Redlands, California, would include removal of some single-circuit 230kV lines, construction of new double-circuit lines, and reconductoring and modification of some lines.

In addition to the construction of DPV2, related facilities would be constructed to enable safe and efficient system operations. These facilities include a system of compensation banks, improvements to existing substations, a new telecommunications site, and equipment and system upgrades.

The California Public Utilities Commission (CPUC) is the State lead agency for the preparation of the Environmental Impact Report (EIR) in compliance with the requirements of the California Environmental Quality Act (CEQA) (Public Resources Code Section 21000 et. seq.), CEQA implementing guidelines (California Code of Regulations [CCR] Title 14, Section 15000 et. seq.). BLM is the federal lead agency for the preparation of the Environmental Impact Statement (EIS) in compliance with the requirements of the National Environmental Policy Act (NEPA), the Council on Environmental Quality (CEQ) regulation for implementing NEPA (40 Code of Federal Regulations [CFR] 1500 – 1508), and the BLM NEPA guidance handbook (H-1790-1). A joint CPUC/BLM EIR/EIS is being prepared.

The purpose of this letter is to notify the Hualapai Indian Tribe of the Proposed Project and to ask the tribe if it wishes to initiate government to government consultation regarding this project pursuant to the *Executive Memorandum of April 29, 1994*. BLM would value the participation of the tribe in identifying any issues or concerns that the tribe may have regarding this proposed project. BLM would be glad to meet with the tribe to brief you and to assist in identifying any issues or concerns. Please let us know if you need more information, would like to initiate formal government-to-government consultation for this project, or want to identify any issues or concerns that need to be addressed during the NHPA or NEPA review processes. We would also appreciate some notice if the Hualapai Indian Tribe believes that the project lies outside your area of interest and you do not wish to consult or be contacted about this project in the future. You may informally contact us by phone, letter or email to let us know of your interest or preference for involvement in this proposed project. The BLM contact representatives for this project are:

John Kalish, Supervisor. Lands, Minerals & Recreation

Phone: 760-251-4849

Email: John Kalish@ca.blm.gov

Claude Kirby, Project Manager

Phone: 760-251-4850

Email: Claude Kirby@ca.blm.gov

Rolla Queen, Heritage and Cultural Resources Program

Phone: 951-697-5386

Email: Rolla Queen@ca.blm.gov

If you have written information or comments you would like to share, please send them to:

Gail Acheson Field Manager Palm Springs and South Coast Field Office Bureau of Land Management 690 West Garnet Avenue, P.O. Box 581260 North Palm Springs, California 92258-1260

We look forward to hearing from and consulting with you on this project.

Sincerely,

Elena Min Zuez Acting Gail Acheson Jon Field Manager

Attachments



United States Department of the Interior BUREAU OF LAND MANAGEMENT

Palm Springs/South Coast Field Office 690 W. Garnet Avenue P.O. Box 581260 North Palm Springs, CA 92258 www.ca.blm.gov/palmsprings



In Reply Refer To: CACA-19705/8120 (CA660)P

CERTIFIED MAIL - RETURN RECEIPT REQUESTED

007 2 4 705

Charles Wood, Chairman Chemehuevi Tribal Council P.O. Box 1976 Havasu Lake, CA 92363

Dear Chairman Wood,

The Bureau of Land Management (BLM) recently informed you that we are currently evaluating three (3) similar, but separate, proposed electric power transmission system projects in California and Arizona that would variously include installation of new transmission lines, construction of new substations, and upgrades to existing substations. These three projects are referred to as the Blythe Energy Transmission Line Project, the Desert Southwest Transmission Line Project, and the Southern California Edison Devers to Palo Verde No. 2 Transmission Line Project (Proposed Project). Briefing papers for the three projects were also provided in the earlier notification. At this time, we would like to notify you that the BLM is beginning the initial scoping and public involvement phase for the Southern California Edison Devers to Palo Verde No. 2 Transmission Line Project. Attached for your reference are informational materials about the Proposed Project.

Southern California Edison Company (SCE) proposes to construct a new 230-mile, high-voltage electric transmission line between California and Arizona known as the Devers to Palo Verde No. 2 500 kilovolt (kV) transmission line. Operation of the proposed line would require that upgrades be made to certain existing SCE transmission facilities in California. The proposed line and transmission facility upgrades are known as the Devers to Palo Verde No. 2 Transmission Project (DPV2). DPV2 would be constructed within existing and new SCE transmission line rights-of-way. Construction of DPV2 would add transmission facilities necessary to import additional lower-cost electricity into California from the Southwest.

DPV2 would be constructed from SCE's Devers Substation (Devers) located near Palm Springs, California to the Harquahala Generating Station (Harquahala), located near the Palo Verde Nuclear Generating Station (PVNGS) west of Phoenix, Arizona. The proposed line would extend for 230 miles, of which 102 miles are located in Arizona and 128 miles are located in California. The majority of the DPV2 route would parallel SCE's existing Devers to Palo Verde No. 1 (DPV1) 500kV transmission line. Upgrades to SCE's existing 230kV transmission system

between Devers and SCE's Vista Substation in the City of Grand Terrace, California, and the San Bernardino Substation in the City of Redlands, California, would include removal of some single-circuit 230kV lines, construction of new double-circuit lines, and reconductoring and modification of some lines.

In addition to the construction of DPV2, related facilities would be constructed to enable safe and efficient system operations. These facilities include a system of compensation banks, improvements to existing substations, a new telecommunications site, and equipment and system upgrades.

The California Public Utilities Commission (CPUC) is the State lead agency for the preparation of the Environmental Impact Report (EIR) in compliance with the requirements of the California Environmental Quality Act (CEQA) (Public Resources Code Section 21000 et. seq.), CEQA implementing guidelines (California Code of Regulations [CCR] Title 14, Section 15000 et. seq.). BLM is the federal lead agency for the preparation of the Environmental Impact Statement (EIS) in compliance with the requirements of the National Environmental Policy Act (NEPA), the Council on Environmental Quality (CEQ) regulation for implementing NEPA (40 Code of Federal Regulations [CFR] 1500 – 1508), and the BLM NEPA guidance handbook (H-1790-1). A joint CPUC/BLM EIR/EIS is being prepared.

The purpose of this letter is to notify the Chemehuevi Tribal Council of the Proposed Project and to ask the tribe if it wishes to initiate government to government consultation regarding this project pursuant to the *Executive Memorandum of April 29, 1994*. BLM would value the participation of the tribe in identifying any issues or concerns that the tribe may have regarding this proposed project. BLM would be glad to meet with the tribe to brief you and to assist in identifying any issues or concerns. Please let us know if you need more information, would like to initiate formal government-to-government consultation for this project, or want to identify any issues or concerns that need to be addressed during the NHPA or NEPA review processes. We would also appreciate some notice if the Chemehuevi Tribal Council believes that the project lies outside your area of interest and you do not wish to consult or be contacted about this project in the future. You may informally contact us by phone, letter or email to let us know of your interest or preference for involvement in this proposed project. The BLM contact representatives for this project are:

John Kalish, Supervisor. Lands, Minerals & Recreation

Phone: 760-251-4849

Email: John Kalish@ca.blm.gov

Claude Kirby, Project Manager

Phone: 760-251-4850

Email: Claude Kirby@ca.blm.gov

Rolla Queen, Heritage and Cultural Resources Program

Phone: 951-697-5386

Email: Rolla Queen@ca.blm.gov

If you have written information or comments you would like to share, please send them to:

Gail Acheson Field Manager Palm Springs and South Coast Field Office Bureau of Land Management 690 West Garnet Avenue, P.O. Box 581260 North Palm Springs, California 92258-1260

We look forward to hearing from and consulting with you on this project.

Elena Minguey Acting Gail Acheson for Field Manager

Attachments

Fact Sheet





Devers-Palo Verde 500 kV No. 2 Transmission Line Project Component: Devers Substation to Harquahala Generating Station

Southem California Edison (SCE) is proposing to construct a major new electric transmission line to import power generated in Arizona into southem California. The project is the Devers—Palo Verde 500 kV No. 2 Transmission Line Project (DPV2). The environmental review of this major project is being managed by the California Public Utilities Commission (CPUC) and the United States Department of Interior, Bureau of Land Management (BLM). The CPUC as the lead agency under California law, and the BLM, as the federal lead agency will prepare a Draft and Final Environmental Impact Report/Environmental Impact Statement (EIR/EIS) to comply with the California Environmental Quality Act (CEQA) and the National Environmental Policy Act (NEPA).

DPV2 would span a total of 278 miles, including approximately 102 miles in Arizona and 176 miles in California. The project consists of two components — construction from Devers Substation to Harquahala Generating Station (the subject of this fact sheet), and upgrades to the west of Devers Substation.

Devers Substation to Harquahala Generating Station


SCE would build a new 230-mile, 500-kilovolt (kV) transmission line from SCE's Devers Substation (north of Palm Springs) to the Harquahala Generating Station near Wintersburg, Arizona, roughly following the route of Interstate 10. This segment parallels SCE's existing 500 kV transmission line, Devers-Palo Verde No. 1. In California, this project segment would be 128 miles long, located in unincorporated Riverside County and the Cities of Palm Springs, Cathedral City,

and Coachella. In Arizona, it would be 102 miles long, and within La Paz and Maricopa Counties.



Upgrades West of Devers Substation

The installation of the new 500 kV transmission line into Devers Substation would also require the upgrading



of transmission lines that serve the more developed portions of southern California. Along 40 miles of existing transmission corndors (through the Cities of Palm Springs, Banning, Beaumont, and Calimesa), one new 230 kV transmission line would be built and two existing lines removed. Along two other existing transmission line segments (in the Cities of Redlands, Loma Linda, Colton, and Grand Terrace), existing transmission towers would be reconductored (existing wires would be replaced with new, larger capacity wires).

Alternatives to the DPV2 Project

The CPUC and BLM will consider a wide range of alternatives to the DPV2 project in the EIR/EIS. Under CEQA and NEPA requirements, alternatives must reduce or avoid the significant impacts of the DPV2 project. Alternatives considered will include those suggested by SCE in its application, as well as those suggested during scoping and those developed by the EIR/EIS team. The "No Project Alternative," in which the DPV2 project would not be built, will also be evaluated.

For additional information on the DPV2 Project, and a schedule of public meetings (they will be posted when dates and locations are determined, please check the project website at:

http://www.cpuc.ca.gov/environment/info/aspen/dpv2/dpv2.htm

Alternatively, you can call the project hotline at (800) 886-1888 or send an e-mail to the DPV2 project tearn at dpv2@aspeneg.com.


500 kV Line: Devers Substation to Harquahala Switchyard

Along this 230-mile segment, the proposed DPV2 transmission line would parallel the existing DPV1 500 kV transmission line for nearly its entire length. A projected 784 new towers would be constructed. Towers would be of three different types, but would be the same type as those currently used for DPV1 (see photos on this page). Construction vehicles would use existing access roads, but new spur roads (from each existing tower to each new tower, approximately 300 feet away from each existing tower) would be constructed.

There are four major segments of the Devers-Harquahala component (described from west to east):

Devers Substation to Chiriaco Summit

East of the SCE Devers Substation would pass through or adjacent to the Cities of Palm Springs, Cathedral City, and Indio, as well as through unincorporated Riverside County. The route would traverse 2.3 miles of the Coachella Valley Preserve and National Wildlife Refuge (established primarily to protect the Coachella Valley fringe-toed lizard), and would cross a corner of the Agua Caliente Indian Reservation. It would be north of and essentially parallel to Interstate 10 until the Cactus Center rest area, where the line would cross to the south side of the freeway,



Chiriaco Summit to Blythe

This segment would pass through undeveloped desert lands owned primarily by the BLM. The transmission line would be south of Interstate 10, within 3 miles of the freeway. This segment would pass about one mile south of the community of Desert Center, and would pass through the BLM-designated Alligator Rock Area of Critical Environmental Concern.

Palo Verde Valley

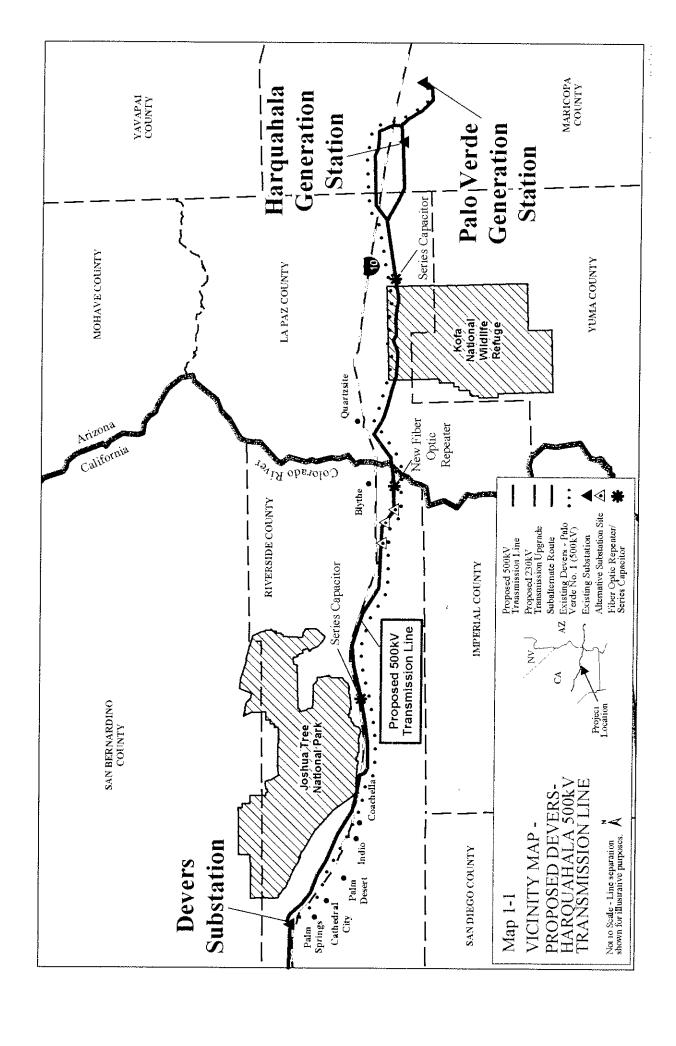
For nearly 10 miles, the route would be located in the agricultural lands of the Palo Verde Valley, south of the City of Blythe. New towers in this area would be the same style as the existing towers now located in the farmlands (see photo, above) and would be located immediately adjacent to (but 300 feet away from) each existing tower. Southeast of Blythe, the route would cross the Colorado River into Arizona (see photo, lower left).

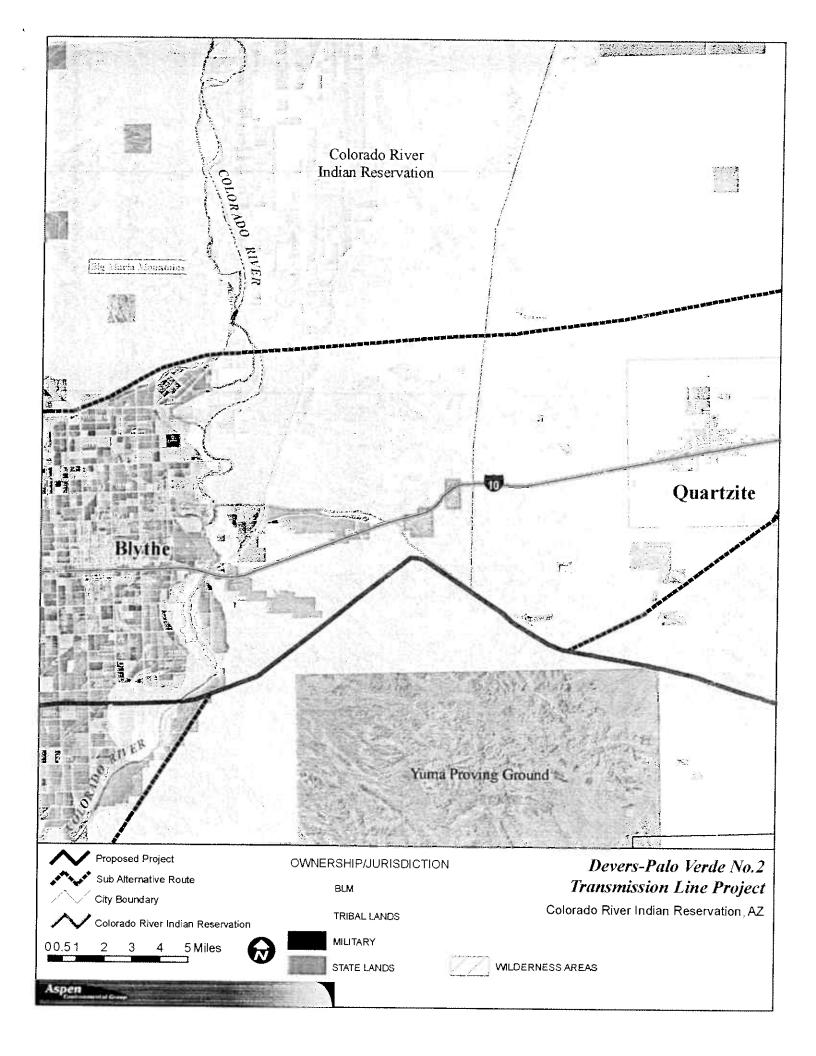
Colorado River to Harquahala Switchyard

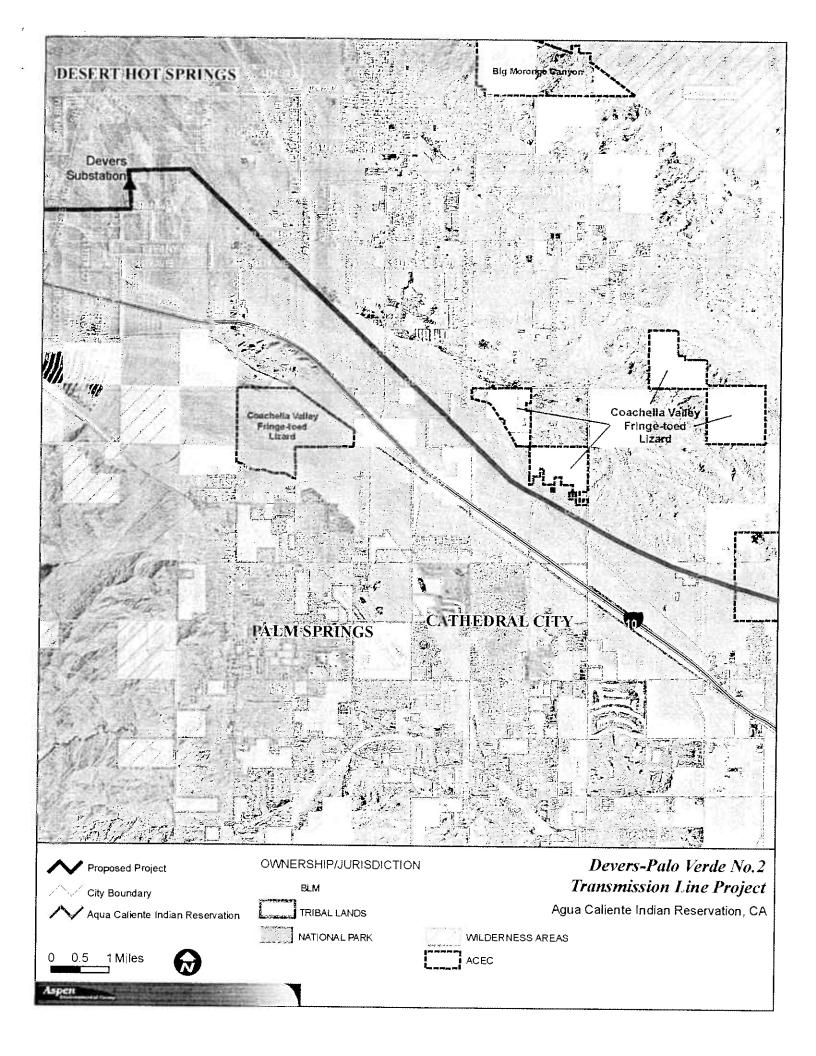
The 102-mile Arizona segment would be primarily on BLM land. The route would also include 24 miles through the Kofa National Wildlife Refuge. Within the Refuge, the route would parallel the existing DPV1 transmission line and a natural gas pipeline. A few miles of private land and Arizona state lands would also be crossed. The transmission line would terminate about 15 miles west of Wintersburg, in the area surrounding the Palo Verde Nuclear Generating Station that also includes several gas-fired power plants.

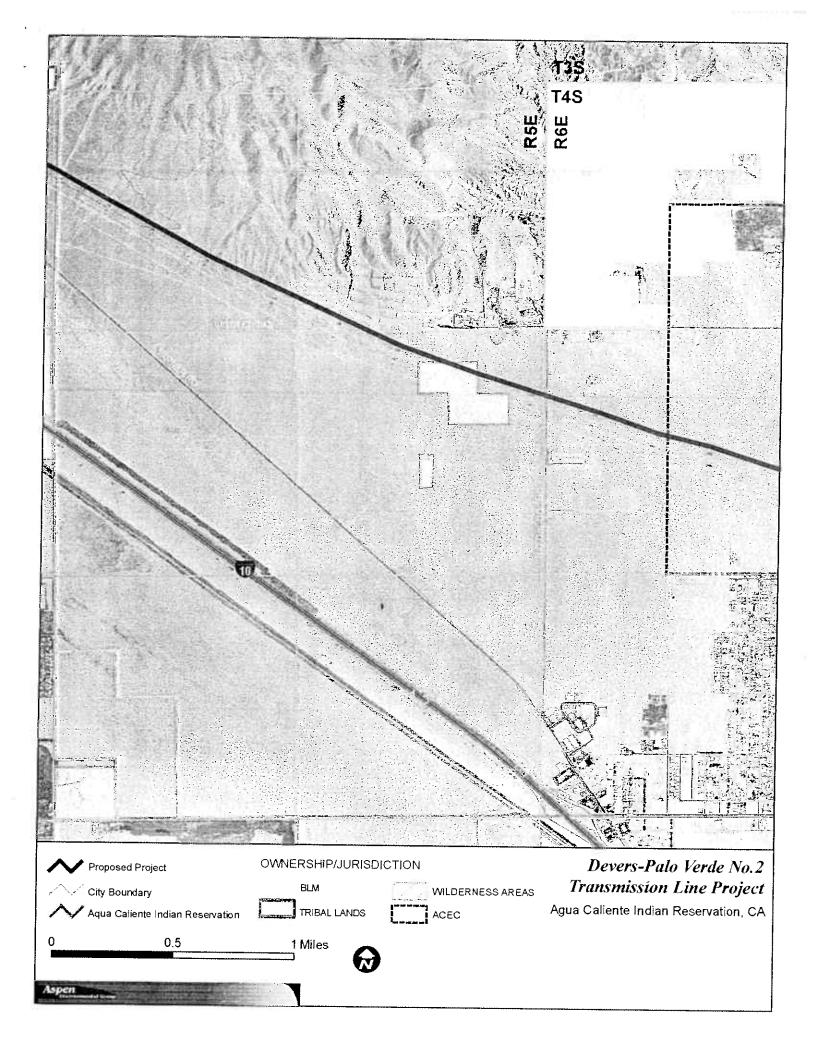
		and the state of t	· · · · · · · · · · · · · · · · · · ·
	ASA.		
	N-4		
2.			
SOUTH TO A			
			8.0
一种结构			
DPV1 crossing of the Cofor	ado River		是由

Schedule for Environmental Review			
Public and agency scoping meetings	October and November 2005		
Release of Draft EIR/EIS	May 2006		
Public meetings on Draft EIR/EIS	June 2006		
Release of Final EIR/EIS	August 2006		
CPUC Decision	December 2006		
BLM Decision	October 2006		









Fact Sheet





Devers-Palo Verde 500 kV No. 2 Transmission Line Project Component: 230 kV Upgrades West of Devers Substation


Southem California Edison (SCE) is proposing to construct a major new electric transmission line to import power generated in Arizona into southem California. The project is the Devers—Palo Verde 500 kV No. 2 Transmission Line Project (DPV2). The environmental review of this major project is being managed by the California Public Utilities Commission (CPUC) and the United States Department of Interior, Bureau of Land Management (BLM). The CPUC as the lead agency under California law, and the BLM, as the federal lead agency will prepare a Draft and Final Environmental Impact Report/Environmental Impact Statement (EIR/EIS) to comply with the California Environmental Quality Act (CEQA) and the National Environmental Policy Act (NEPA).

DPV2 would span a total of 278 miles, including approximately 102 miles in Anzona and 176 miles in California. The project consists of two components — construction from Devers Substation to Harquahala Generating Substation (the subject of this fact sheet), and upgrades to the west of Devers Substation.

Devers Substation to Harquahala Generating Station


SCE would build a new 230-mile, 500-kilovolt (kV) transmission line from SCE's Devers Substation (north of Palm Springs) to the Harquahala Generating Station near Wintersburg, Arizona, roughly following the route of Interstate 10. This segment parallels SCE's existing 500 kV transmission line, Devers—Palo Verde No. 1. In California, this project segment would be 128 miles long, located in unincorporated Riverside County and the Cities of Palm Springs, Cathedral City,

and Coachella. In Arizona, it would be 102 miles long, and within La Paz and Maricopa Counties.



Upgrades West of Devers Substation

The installation of the new 500 kV transmission line into Devers Substation would also require the upgrading



of transmission lines that serve the more developed portions of southern California. Along 40 miles of existing transmission corridors (through the Cities of Palm Springs, Banning, Beaumont, and Calimesa), one new 230 kV transmission line would be built and two existing lines removed. Along two other existing transmission line segments (in the Cities of Redlands, Loma Linda, Colton, and Grand Terrace), existing transmission towers would be reconductored (existing wires would be replaced with new, larger capacity wires).

Alternatives to the DPV2 Project

The CPUC and BLM will consider a wide range of alternatives to the DPV2 project in the EIR/EIS. Under CEQA and NEPA requirements, alternatives must reduce or avoid the significant impacts of the DPV2 project. Alternatives considered will include those suggested by SCE in its application, as well as those suggested during scoping and those developed by the EIR/EIS team. The "No Project Alternative," in which the DPV2 project would not be built, will also be evaluated

For additional information on the DPV2 Project, and a schedule of public meetings (they will be posted when dates and locations are determined, please check the project website at:

http://www.cpuc.ca.gov/environment/info/aspen/dpv2/dpv2.htm

Alternatively, you can call the project hotline at (800) 886-1888 or send an e-mail to the DPV2 project team at dpv2@aspeneg.com.

Upgrades West of Devers Substation

Two different types of construction would occur within SCE's existing transmission corridors between the Devers Substation and the westem ends of the project in the Cities of Redlands and Grand Terrace. Along the segment west of Devers Substation, an existing transmission corridor would be reconfigured with the removal of existing lines and construction of one new line. At the west end of the route, two short segments of existing transmission lines would only be reconductored with no tower changes. They are described in more detail below.

Devers Substation to San Bernardino Junction


As part of the DPV2 project, SCE would upgrade the existing transmission corridor from the Devers Substation to San Bernardino Junction (located just west of the end of San Timoteo Canyon just southeast of the City of Loma Linda). In this 40mile segment, there are currently three separate transmission lines that would be affected by the project: two singlecircuit lines and one double-circuit line (see photo below). SCE would remove two single-circuit lines entirely, construct one new double-circuit line, and increase the capacity of the remaining existing line by installing new wires (this process is called "reconductoring"). When the project is complete. there would be two transmission lines in the comdor, as compared with the three that currently exist. The new and reconductored lines would be able to carry substantially more electricity.

This component of DPV2 would be primarily within Riverside County but would enter San Bernardino County at its western end. The corridor passes through the following cities: Redlands, Calimesa, Beaumont, Banning, and Palm Springs (Devers Substation). Unincorporated areas of Riverside County would also be traversed by the project. This segment of the project would also pass through 4.4 miles of land across the Morongo Indian Reservation.

From the Devers Substation to Calimesa (26 miles), the corndor would be north of Interstate 10. Much of the land along this segment is undeveloped, but the corridor also passes through residential communities in several areas (primarily in Beaumont, Calimesa, and unincorporated areas between Cabazon and White Water). At Calimesa, the corridor crosses Interstate 10 and traverses the hills south of San Timoteo Canyon for about seven miles (see photo, upper right).

San Bernardino Junction to San Bernardino Substation


This project segment is 3.4 miles long and passes through the Cities of Loma Linda and Redlands and unincorporated San Bemardino County. The existing corridor includes two double-circuit 230 kV tower lines, each of which would have one of its two circuits reconductored. The existing SCE San Bemardino Substation is located on San Bemardino Avenue just west of Mountain View Avenue, at the end of the transmission line shown in the photo at right.



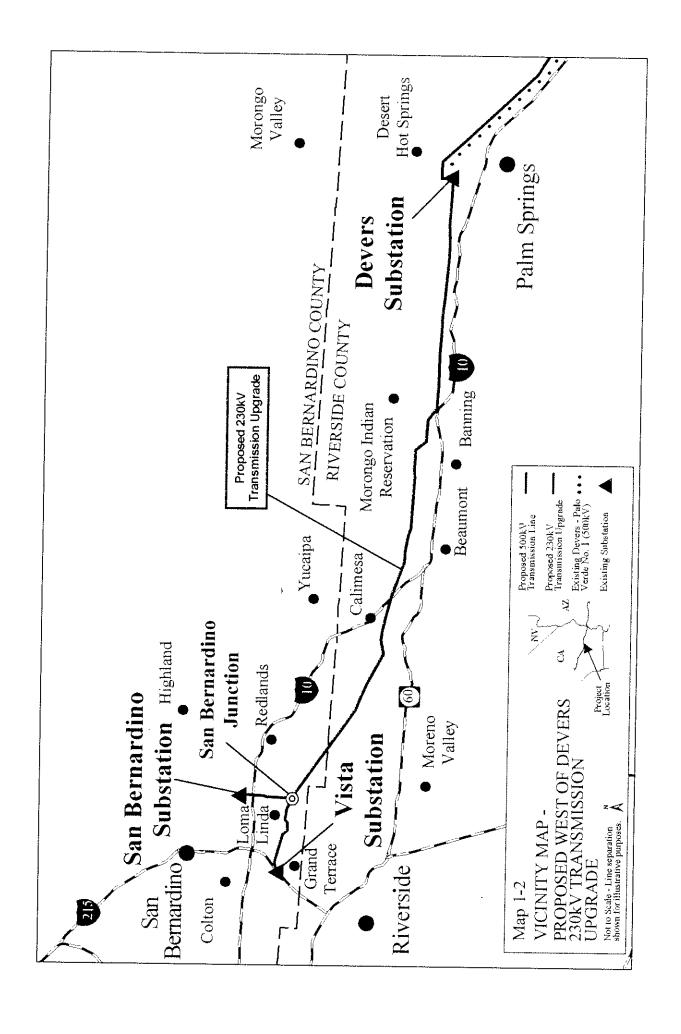


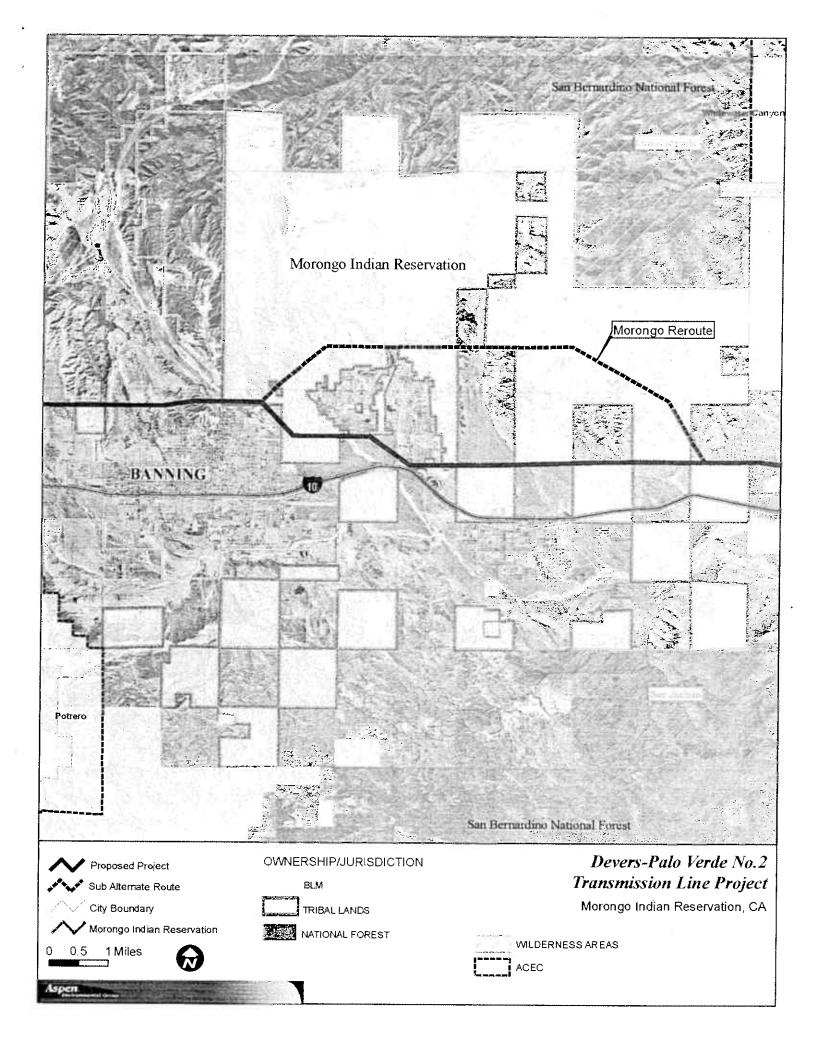
San Bernardino Junction to Vista Substation

Along this 4.8-mile segment, SCE would reconductor both circuits on an existing double-circuit 230 kV line, ending at SCE's Vista Substation (in Grand Terrace on Newport Avenue adjacent to Interstate 215). Construction on this segment would occur within the City of Grand Terrace.



Schedule for Environmental Review		
Public and agency scoping meetings	October and November 2005	
Release of Draft EIR/EIS	May 2006	
Public meetings on Draft EIR/EIS	June 2006	
Release of Final EIR/EIS	August 2006	
CPUC Decision	December 2006	
BLM Decision	October 2006	





Tribal Government Consultation Sothern California Edison Devers-Palo Verde II Transmission Line Project

Mr. Raphael Bear President Fort McDowell Yavapai Nation P.O. Box 17779 Fountain Hills, AZ 85269

Ms. Carmen Bradley Chairwoman Kaibab-Paiute Tribe HC65, Box 2 Fredonia, AZ 86022

Ms. Sherry Cordova Chairwoman Cocopah Tribal Council County 15th & Avenue G Somerton, AZ 85350

H. Paul Cuero, Jr. Chairman Campo Band of Mission Indians 36190 Church Road, Suite 1 Campo, CA 91906

Mr. Daniel Eddy, Jr. Chairman Colorado River Tribal Council Rt. 1, Box 23-B Parker, AZ 85344

Mr. Leroy Elliott Chairman Manzanita Band of Mission Indians P.O. Box 1302 Boulevard, CA 91905

Mr. Terry Enos Chairman Ak-Chin Indian Community 42507 West Peters & Nall Road Maricopa, AZ 85239 Mr. Jamie Fullmer Chairman Yavapai-Apache Nation 2400 West Datsi Street Camp Verde, AZ 86322

Mr. Michael Jackson, Sr. President Fort Yuma Quechan Tribe P.O. Box 1899 Yuma, AZ 85366-1899

Mr. John James Chairman Cabazon Band of Mission Indians 84-245 Indio Springs Drive Indio, CA 92203-3449

Mr. Ernie Jones, Sr. President Yavapai-Prescott Indian Tribe 530 East Merritt Street Prescott, AZ 86301

Mr. Maurice Lyons Chairman Morongo Band of Mission Indians 11581 Potrero Road Banning, CA 92220

Mr. Deron Marquez Chairman San Manuel Band of Mission Indians P.O. Box 266 Patton, CA 92369

Ms. Mary Ann Martin Chairwoman Augustine Band of Mission Indians P.O. Box 846 Coachella, CA 92236

Tribal Government Consultation Sothern California Edison Devers-Palo Verde II Transmission Line Project

Ms. Nora McDowell Chairwoman Fort Mojave Tribal Council 500 Merriman Avenue Needles, CA 92363

Mr. Dean Mike Chairman Twenty-Nine Palms Band of Mission Indians 46-200 Harrison Place Coachella, CA 92236

Mr. Richard Milanovich Chairman Agua Caliente Band of Cahuilla Indians 600 East Tahquitz Canyon Way Palm Springs, CA 92262

Mr. Richard Narcia Governor Gila River Indian Community Council P.O. Box 97 Sacaton, AZ 85247

Ms. Joni Ramos President Salt River Pima-Maricopa Indian Community Council 10005 East Osborn Road Scottsdale, AZ 85256

Mr. Jerome Salgado, Sr. Chairman Cahuilla Band of Mission Indians P.O. Box 391760 Anza, CA 92539-1760

Mr. Robert Salgado, Sr. Spokesman Soboba Band of Luiseno Indians P.O. Box 487 San Jacinto, CA 92581 Ms. Vivian Saunders Chairwoman Tohono O'odham Nation P.O. Box 837 Sells, AZ 85634

Mr. Wayne Taylor, Jr. Chairman The Hopi Tribe P.O. Box 123 Kykotsmovi, AZ 86039

Mr. Rex Tilousi Chairman Havasupai Tribe P.O. Box 10 Supai, AZ 86435

Mr. Raymond Torres Chairman Torres-Martinez Desert Cahuilla Indians P.O. Box 1160 Thermal, CA 92274

Mr. Charles Vaughan Chairman Hualapai Indian Tribe P.O. Box 179 Peach Springs, AZ 86434

Mr. Charles Wood Chairman Chemehuevi Tribal Council P.O. Box 1976 Havasu Lake, CA 92363

DISTRIBUTION LIST - TRIBES

Mr. Raphael Bear, President Fort McDowell Yavapai Nation P.O. Box 17779 Fountain Hills, AZ 85269

H. Paul Cuero, Jr., Chairman Campo Band of Mission Indians 36190 Church Road, Suite I Campo, CA 91906

Mr. Terry Enos, Chairman Ak-Chin Indian Community 42507 West Peters & Nail Road Maricopa, AZ 85239

Mr. John James, Chairman Cabazon Band of Mission Indians • 84-245 Indio Springs Drive Indio, CA 92203-3449

Mr. Deron Marquez, Chairman San Manuel Band of Mission Indians P.O. Box 266 Patton, CA 92369

Mr. Dean Mike, Chairman Twenty-Nine Palms Band of Mission Indians 46-200 Harrison Place Coachella, CA 92236

Ms. Joni Ramos, President Salt River Pima-Maricopa Indian Community Council 10005 East Osborn Road Scottsdale, AZ 85256

Ms. Vivian Saunders, Chairwoman Tohono O'odham Nation P.O. Box 837 Sells, AZ 85634

Mr. Raymond Torres, Chairman Torres-Martinez Desert Cahuilla Indians P.O. Box 1160 Thermal, CA 92274 Ms. Carmen Bradley, Chairwoman Kaibab-Paiutc Tribe HC65, Box 2 Fredonia, AZ 86022

Mr. Daniel Eddy. Jr., Chairman Colorado River Tribal Council Rt. 1, Box 23-B Parker, AZ 85344

Mr. Jamie Fullmer, Chairman Yavapai-Apache Nation 2400 West Datsi Street Camp Verde, AZ 86322

Mr. Emie Jones, Sr., President Yavapai-Prescott Indian Tribe 530 East Merritt Street Prescott, AZ 86301

Ms. Mary Ann Martin, Chairwoman Augustine Band of Mission Indians P.O. Box 846 Coachella, CA 92236

Mr. Richard Milanovich, Chairman Agua Caliente Band of Cahuilla Indians 600 East Tahquitz Canyon Way Palm Springs, CA 92262

Mr. Jerome Salgado, Sr., Chairman Cahuilla Band of Mission Indians P.O. Box 391760 Anza, CA 92539-1760

Mr. Wayne Taylor, Jr., Chairman The Hopi Tribe P.O. Box 123 Kykotsmovi, AZ 86039

Mr. Charles Vaughan, Chairman Hualapai Indian Tribe P.O. Box 179 Peach Springs, AZ 86434 Ms. Sherry Cordova, Chairwoman Cocopah Tribal Council County 15th & Avenue G Somerton, AZ 85350

Mr. Leroy Elliott, Chairman Manzanita Band of Mission Indians P.O. Box 1302 Boulevard, CA 91905

Mr. Michael Jackson, Sr., President Fort Yuma Quechan Tribe P.O. Box 1899 Yuma, AZ 85366-1899

Mr. Maurice Lyons, Chairman Morongo Band of Mission Indians 11581 Potrero Road Banning, CA 92220

Ms. Nora McDowell, Chairwoman Fort Mojave Tribal Council 500 Merriman Avenue Needles, CA 92363

Mr. Richard Narcia, Governor Gila River Indian Community Council P.O. Box 97 Sacaton, AZ 85247

Mr. Robert Salgado, Sr., Spokesman Soboba Band of Luiseno Indians P.O. Box 487 San Jacinto, CA 92581

Mr. Rex Tilousi, Chairman Havasupai Tribe P.O. Box 10 Supai, AZ 86435

Mr. Charles Wood, Chairman Chemehueví Tribal Council P.O. Box 1976 Havasu Lake, CA 92363

DISTRIBUTION LIST - CONTACTS

Mr. Thomas Davis, Chief Planning and Development Officer Agua Caliente Band of Cahuilla Indians 650 East Tahquitz Canyon Way Palm Springs, CA 92262

Ms. Nancy Nelson, Director Ak Chin Indian Community 42507 West Peters & Nall Road Maricopa, AZ 85239

Mr. Bill Anderson, Director Cabazon Band of Mission Indians 84-245 Indio Springs Drive Indio, CA 92203-3449

Mr. Ron Escobar, Tribal Council Member Chemehuevi Tribal Council P.O. Box 1976 Havasu Lake, CA 92363

Ms. Priscilla Eswonia, Colorado River Indian Tribe P.O. Box 18 Parker, AZ 85344

Mr. David Harper, Colorado River Indian Tribe Route 1, Box 23-B Parker, AZ 85344-1899

Mr. Felton Bricker, Sr., Fort Mojave Indian Tribe 10489 McDowell Circle Mohave Valley, AZ 86440

Mr. Lorey Cachora, Cultural Resources Consultant Fort Yuma Quechan Tribe P.O. Box 894 Winterhaven, CA 85366-1899

Ms. Brenda Drye, Director Kaibab Paiute Tribe HC65, Box 2 Fredonia, AZ 86022

Mr. Britt Wilson, Project Manager and Cultural Resources Coordinator Morongo Band of Mission Indians 245 North Murray Street Banning, CA 92220 Mr. Joe Nixon, Cultural Preservation Coordinator Agua Caliente Band of Cahuilla Indians 650 East Tahquitz Canyon Way Palm Springs, CA 92262

Ms. Tia Chullakorn, Environmental Coordinator Augustine Band of Mission Indians P.O. Box 846 Coachella, CA 92236

Mr. Anthony Madrigal, Jr., Director Cahuilla Band of Mission Indians P.O. Box 391760 Anza, CA 92539-1760

Ms. Irene Anthony, Tribal Administrator Chemehuevi Tribal Council P.O. Box 1976 Havasu Lake, CA 92363

Dr. Michael Tsosie, Director Colorado River Indian Tribe Route 1, Box 23-B Parker, AZ 85344

Ms. Karen Ray, Language Specialist Fort McDowell Yavapai Nation P.O. Box 17779 Fountain Hills, AZ 85269

Ms. Pauline Jose, Director Fort Yuma Quechan Tribe P.O. Box 1899 Yuma, AZ 85366-1899

Mr. Barnaby Lewis, Cultural Resources Specialist Gila River Indian Community P.O. Box 2140 Sacaton, AZ 85247

Mr. Keith Adkins, Environmental Manager - Manzanita Band of Mission Indians P.O. Box 1302 Boulevard, CA 91905

Ms. Dezbah Hatathli, Salt River Pima-Maricopa Indian Community Council 10005 East Osborn Road Scottsdale, AZ 85256 Ms. Margaret Parks, Director of Planning Agua Caliente Band of Cahuilla Indians 650 East Tahquitz Canyon Way Palm Springs, CA 92262

Mr. Judy Stapp, Director Cabazon Band of Mission Indians 84-245 Indio Springs Drive Indio, CA 92203-3449

Mr. Darryl King, Tribal Council Member Chemehuevi Tribal Council P.O. Box 1603 Havasu Lake, CA 92363

Ms. Lisa Wanstall, Director Cocopah Indian Tribe County 15 & Avenue G Somerton, AZ 85350

Ms. Mamie Harper, Colorado River Indian Tribe P.O. Box 18 Parker, AZ 85344

Ms. Linda Otero, Director Fort Mojave Indian Tribe P.O. Box 5990 Mojave Valley, AZ 86440

Ms. Willa Scott, Fort Yuma Quechan Tribe P.O. Box 1899 Yuma, AZ 85366-1899

Ms. Loretta Jackson, Tribal Historic Preservation Officer Hualapai Tribal Council P.O. Box 310 Peach Springs, AZ 86434

Karen Woodard, Realty Administrator/Project Manager Morongo Band of Mission Indians 245 North Murray Street Banning, CA 92220

Mr. Leigh Kuwanwisiwma, Director The Hopi Tribe P.O. Box 123 Kykotsmovi, AZ 86039 Mr. Peter Steere, Program Manager Tohono O'odham Nation P.O. Box 837 Sells, AZ 85634

Mr. Anthony Madrigal, Sr., Cultural Director Twenty-nine Palms Band of Mission Indians 47250 Dillon Road Coachella, CA 92236 Mr. Gary Resvoloso, Torres-Martinez Desert Cahuilla Indians P.O. Box 1160 Thermal, CA 92274

Mr. Chris Coder, Archaeologist Yavapai-Apache Nation 2400 West Datsi Street Camp Verde, AZ 86322 Mr. Alberto Ramirez, Environmental Coordinator Torres-Martínez Desert Cahuilla Indians P.O. Box 1160 Thermal, CA 92274

Ms. Nancy Hayden, Director Yavapai-Prescott Indian Tribe 530 East Merritt Street Prescott, AZ 86301-2038

Tribal Government Consultation – Other Contacts Sothern California Edison Devers-Palo Verde II Transmission Line Project

Mr. Keith Adkins Environmental Manager Manzanita Band of Mission Indians P.O. Box 1302 Boulevard, CA 91905

Mr. Bill Anderson Director Environmental Affairs Cabazon Band of Mission Indians 84-245 Indio Springs Drive Indio, CA 92203-3449

Ms. Irene Anthony Tribal Administrator Chemehuevi Tribal Council P.O. Box 1976 Havasu Lake, CA 92363

Mr. Felton Bricker, Sr. Fort Mojave Indian Tribe 10489 McDowell Circle Mohave Valley, AZ 86440

Mr. Lorey Cachora Cultural Resources Consultant Fort Yuma Quechan Tribe P.O. Box 894 Winterhaven, CA 85366-1899

Ms. Tia Chullakorn Environmental Coordinator Augustine Band of Mission Indians P.O. Box 846 Coachella, CA 92236

Mr. Chris Coder Archaeologist Cultural Resources Program Yavapai-Apache Nation 2400 West Datsi Street Camp Verde, AZ 86322 Mr. Thomas Davis Chief Planning and Development Officer Agua Caliente Band of Cahuilla Indians 650 East Tahquitz Canyon Way Palm Springs, CA 92262

Ms. Brenda Drye Director Cultural Resources Kaibab Paiute Tribe HC65, Box 2 Fredonia, AZ 86022

Mr. Ron Escobar Tribal Council Member Chemehuevi Tribal Council P.O. Box 1976 Havasu Lake, CA 92363

Ms. Priscilla Eswonia Mohave Elders Committee Colorado River Indian Tribe P.O. Box 18 Parker, AZ 85344

Mr. David Harper Mohave Elders Committee Colorado River Indian Tribe Route 1, Box 23-B Parker, AZ 85344-1899

Ms. Mamie Harper Mohave Elders Committee Colorado River Indian Tribe P.O. Box 18 Parker, AZ 85344

Ms. Dezbah Hatathli Cultural Resources Office Salt River Pima-Maricopa Indian Community Council 10005 East Osborn Road Scottsdale, AZ 85256

Tribal Government Consultation – Other Contacts Sothern California Edison Devers-Palo Verde II Transmission Line Project

Ms. Nancy Hayden Director Cultural Resources Program Yavapai-Prescott Indian Tribe 530 East Merritt Street Prescott, AZ 86301-2038

Ms. Loretta Jackson Tribal Historic Preservation Officer Office of Cultural Resources Hualapai Tribal Council P.O. Box 310 Peach Springs, AZ 86434

Ms. Pauline Jose Director Cultural Preservation Committee Fort Yuma Quechan Tribe P.O. Box 1899 Yuma, AZ 85366-1899

Mr. Darryl King Tribal Council Member Chemehuevi Tribal Council P.O. Box 1603 Havasu Lake, CA 92363

Mr. Leigh Kuwanwisiwma
Director
Department of Natural Resources
The Hopi Tribe
P.O. Box 123
Kykotsmovi, AZ 86039

Mr. Barnaby Lewis Cultural Resources Specialist Gila River Indian Community P.O. Box 2140 Sacaton, AZ 85247 Mr. Anthony Madrigal, Jr. Director Environmental Affairs Cahuilla Band of Mission Indians P.O. Box 391760 Anza, CA 92539-1760

Mr. Anthony Madrigal, Sr.
Cultural Director
Environmental Council
Twenty-nine Palms Band of Mission Indians
47250 Dillon Road
Coachella, CA 92236

Ms. Nancy Nelson Director Cultural Resource Preservation Program Ak Chin Indian Community 42507 West Peters & Nall Road Maricopa, AZ 85239

Mr. Joe Nixon Cultural Preservation Coordinator Agua Caliente Band of Cahuilla Indians 650 East Tahquitz Canyon Way Palm Springs, CA 92262

Ms. Linda Otero Director AhaMakav Cultural Society Fort Mojave Indian Tribe P.O. Box 5990 Mojave Valley, AZ 86440

Ms. Margaret Parks
Director of Planning
Agua Caliente Band of Cahuilla Indians
650 East Tahquitz Canyon Way
Palm Springs, CA 92262

Mr. Alberto Ramirez Environmental Coordinator Torres-Martinez Desert Cahuilla Indians P.O. Box 1160 Thermal, CA 92274

Tribal Government Consultation - Other Contacts Sothern California Edison Devers-Palo Verde II Transmission Line Project

Ms. Karen Ray Language Specialist Fort McDowell Yavapai Nation P.O. Box 17779 Fountain Hills, AZ 85269

Mr. Gary Resvoloso Torres-Martinez Desert Cahuilla Indians P.O. Box 1160 Thermal, CA 92274

Ms. Willa Scott Quechan Cultural Committee Fort Yuma Quechan Tribe P.O. Box 1899 Yuma, AZ 85366-1899

Mr. Judy Stapp Director Cultural Affairs Cabazon Band of Mission Indians 84-245 Indio Springs Drive Indio, CA 92203-3449

Mr. Peter Steere Program Manager Cultural Affairs Department Tohono O'odham Nation P.O. Box 837 Sells, AZ 85634

Dr. Michael Tsosie Director Colorado River Indian Museum Colorado River Indian Tribe Route 1, Box 23-B Parker, AZ 85344

Ms. Lisa Wanstall Director Cocopah Museum Cocopah Indian Tribe County 15 & Avenue G Somerton, AZ 85350 Mr. Britt Wilson
Project Manager and Cultural Resources
Coordinator
Morongo Planning and Economic
Development
Morongo Band of Mission Indians
245 North Murray Street
Banning, CA 92220

Karen Woodard
Realty Administrator/Project Manager
Morongo Planning and Economic
Development
Morongo Band of Mission Indians
245 North Murray Street
Banning, CA 92220



United States Department of the Interior BUREAU OF LAND MANAGEMENT



Palm Springs/South Coast Field Office 690 W. Garnet Avenue P.O. Box 581260 North Palm Springs, CA 92258 www.ca.blm.gov/palmsprings

In Reply Refer To: CA-669-05-12/CACA-19705/8120 (CA660)P

APR 1 3 2006

CERTIFIED MAIL - RETURN RECEIPT REQUESTED

Richard Milanovich, Chairman Agua Caliente Band of Cahuilla Indians 600 East Tahquitz Canyon Way Palm Springs, CA 92262

Dear Chairman Milanovich,

The Bureau of Land Management (BLM) would like to continue consultation regarding the Devers to Palo Verde 2 Transmission Line Project. Government to government consultation is being pursued with the Agua Caliente Band of Cahuilla Indians in accordance with the *Executive Memorandum of April 29, 1994*. If you have not previously been informed of this proposed transmission line project, then recent proposed modifications or additions to project alternatives may now potentially extend this project into areas that the BLM has determined may be of interest to your tribe. If you have not previously been invited to initiate government-to-government consultation, BLM would like to extend that invitation now and would value the participation of the tribe in identifying any issues or concerns that the tribe may have regarding this proposed project.

As background, Southern California Edison Company (SCE) proposes to construct a new 230-mile, high-voltage electric transmission line between California and Arizona known as the Devers to Palo Verde No. 2 500 kilovolt (kV) transmission line. Operation of the proposed line would require that upgrades be made to certain existing SCE transmission facilities in California. The proposed line and transmission facility upgrades are known as the Devers to Palo Verde No. 2 Transmission Project (DPV2). DPV2 would be constructed within existing and new SCE transmission line rights-of-way. Construction of DPV2 would add transmission facilities necessary to import additional lower-cost electricity into California from the Southwest.

Under SCE's Proposed Action, DPV2 would be constructed from SCE's Devers Substation (Devers) located near Palm Springs, California to the Harquahala Generating Station (Harquahala), located near the Palo Verde Nuclear Generating Station (PVNGS) west of Phoenix, Arizona. The proposed 500Kv line would extend for 230 miles, of which 102 miles are located in Arizona and 128 miles are located in California. The majority of the DPV2 route would parallel SCE's existing Devers to Palo Verde No. 1 (DPV1) 500kV transmission line. The

Proposed Action also would include upgrades to SCE's existing 230kV transmission system between Devers and SCE's Vista Substation in the City of Grand Terrace, California, and the San Bernardino Substation in the City of Redlands, California. This portion of the project, called the West of Devers portion, would include removal of some single-circuit 230kV lines, construction of new double-circuit lines, and reconductoring and modification of some lines.

In addition to the construction of DPV2, related facilities would be constructed to enable safe and efficient system operations. These facilities include a system of compensation banks, improvements to existing substations, a new telecommunications site, and equipment and system upgrades.

ALTERNATIVE TO PROPOSED ACTION: The EIR/EIS Team has proposed consideration of an alternative that will be evaluated for potential replacement of the West of Devers portion of the Proposed Action. The alternative is referred to as the Devers-Valley No. 2 Alternative (D-V Alternative). This alternative would create a new 41.6-mile 500 kV line within the existing SCE Devers-Valley No. 1 500 kV transmission line corridor (see attached figure). The route would traverse a small portion of the San Bernardino National Forest (SBNF) and the Santa Rosa and San Jacinto Mountains National Monument (National Monument). It would also cross the Pacific Crest National Scenic Trail (PCT). Construction of this alternative would require the expansion of the Devers Substation to the northeast, into an area already owned by SCE and currently disturbed, but not graveled.

A brief description of the alternative route is as follows:

The alternative would depart the Devers Substation and head west along the existing SCE Devers-Valley (D-V) No. 1 500 kV transmission line corridor, with each new alternative tower being located about 130 feet south of the existing D-V towers, where feasible. In relatively flat areas, SCE states that it would attempt to locate the new D-V Alternative towers adjacent to existing structures. However, this not always feasible due to topography, line crossings, varying span lengths due to angle points, and increased tower heights due to higher line ratings. In hilly or mountainous terrain, tower locations are generally dictated by terrain features and tower-for-tower spotting is not feasible.

For the first 2.7 miles out of the Devers Substation, the existing D-V line, the D-V Alternative, and the West of Devers Substation (WOD) components of DPV2 would share the same corridor. Upon reaching the community of Whitewater, the D-V Alternative would turn southwest and would cross Interstate 10. The alternative route would continue southwest along the D-V corridor, passing through undeveloped areas within the jurisdiction of the City of Palm Springs for approximately 1.4 miles.

At the Highway 111 crossing, the alternative would enter the Santa Rosa and San Jacinto Mountains National Monument. The route would traverse 1.3 miles (six towers) on the valley floor, then travel southwest up the San Jacinto Mountains and through the rugged terrain of the National Monument. After dropping down from the mountains and leaving National Forest/National Monument lands, the route would continue northwest for 0.9 miles, passing through the unincorporated residential area known as Cabazon Estates and

then paralleling Esperanza Avenue. Traveling west an additional two miles beyond Esperanza Avenue, the route would turn northwest and would pass between two parcels owned by the Morongo Indian Tribe. For approximately 1.1 miles, the alternative would traverse the City of Banning, north of and parallel to Porter Street within Smith Creek.

The route would continue west for one mile adjacent to and traversing Smith Creek, at which point it would traverse the northern boundary of the Potrero Area of Critical Environmental Concern (ACEC) and would be within the ACEC for approximately 1.7 miles. The alternative would cross Highland Springs Avenue (which is the boundary between the Cities of Banning and Beaumont) going west, and approximately 0.7 miles past Highway 79, the route would turn west-southwest and may traverse the northwest corner of the Lamb Canyon Agricultural Preserve.

Traveling southwest for approximately 2.6 miles, the route would cross Laborde Canyon and the adjacent open space areas, and would exit the canyon as it would cross Gilman Springs Road. Continuing southwest across the Ramona Expressway and Princess Ann Road, the route would travel outside of the northwest boundary of the City of San Jacinto and would cross the Colorado River Aqueduct and then the Lakeview Mountains where access roads already exist. The route would terminate at Valley Substation located within the unincorporated community of Romoland. The final 10 towers would be of "Tetra Tower" design to visually match the existing Devers-Valley No. 1 500 kV transmission line towers.

The California Public Utilities Commission (CPUC) is the State lead agency for the preparation of the Environmental Impact Report (EIR) in compliance with the requirements of the California Environmental Quality Act (CEQA) (Public Resources Code Section 21000 et. seq.), CEQA implementing guidelines (California Code of Regulations [CCR] Title 14, Section 15000 et. seq.). BLM is the federal lead agency for the preparation of the Environmental Impact Statement (EIS) in compliance with the requirements of the National Environmental Policy Act (NEPA), the Council on Environmental Quality (CEQ) regulation for implementing NEPA (40 Code of Federal Regulations [CFR] 1500 – 1508), and the BLM NEPA guidance handbook (H-1790-1). A joint CPUC/BLM EIR/EIS is being prepared.

BLM would value the participation of the tribe in identifying any issues or concerns that the tribe may have regarding this proposed project. BLM would be glad to meet with the tribe to brief you and to assist in identifying any issues or concerns. Please let us know if you need more information regarding the project or the newly proposed alternative. Again, if you have not previously been contacted, please let us know if the Agua Caliente Band of Cahuilla Indians would like to initiate formal government-to-government consultation for this project or would want to identify any issues or concerns that need to be addressed during the NHPA or NEPA review processes. We would also appreciate some notice if the Agua Caliente Band of Cahuilla Indians believes that the project lies outside your area of interest and you do not wish to consult or be contacted about this project in the future. You may informally contact us by phone, letter or email to let us know of your interest or preference for involvement in this proposed project. The BLM contact representatives for this project are:

Tom Gey, Acting Supervisor. Lands, Minerals & Recreation

Phone: 760-251-4839

Email: Tom Gey@ca.blm.gov

Claude Kirby, Project Manager

Phone: 760-251-4850

Email: Claude Kirby@ca.blm.gov

Rolla Queen, Heritage and Cultural Resources Program

Phone: 951-697-5386

Email: Rolla Queen@ca.blm.gov

If you have written information or comments you would like to share, please send them to:

Gail Acheson Field Manager Palm Springs and South Coast Field Office Bureau of Land Management 690 West Garnet Avenue, P.O. Box 581260 North Palm Springs, California 92258-1260

We look forward to our consultations with you on this project.

Sincerely,

Gail Acheson Field Manager

Attachments

Devers-Valley No. 2 Alternative

The Devers-Valley No. 2 Alternative (D-V Alternative) would be a new 41.6-mile 500 kV line following the existing SCE Devers-Valley No. 1 500 kV transmission line corridor (see attached figure). The route would traverse a small portion of the San Bernardino National Forest (SBNF) and the Santa Rosa and San Jacinto Mountains National Monument (National Monument). It would also cross the Pacific Crest National Scenic Trail (PCT). Construction of this alternative would require the expansion of the Devers Substation to the northeast, into an area already owned by SCE and currently disturbed, but not graveled. A brief description of the alternative route is as follows:

The alternative would depart the Devers Substation and head west along the existing SCE Devers-Valley (D-V) No. 1 500 kV transmission line corridor, with each new alternative tower being located about 130 feet south of the existing D-V towers, where feasible. In relatively flat areas, SCE states that it would attempt to locate the new D-V Alternative towers adjacent to existing structures. However, this not always feasible due to topography, line crossings, varying span lengths due to angle points, and increased tower heights due to higher line ratings. In hilly or mountainous terrain, tower locations are generally dictated by terrain features and tower-for-tower spotting is not feasible.

For the first 2.7 miles out of the Devers Substation, the existing D-V line, the D-V Alternative, and the West of Devers Substation (WOD) components of DPV2 would share the same corridor. Upon reaching the community of Whitewater, the D-V Alternative would turn southwest and would cross Interstate 10. The alternative route would continue southwest along the D-V corridor, passing through undeveloped areas within the jurisdiction of the City of Palm Springs for approximately 1.4 miles.

At the Highway 111 crossing, the alternative would enter the Santa Rosa and San Jacinto Mountains National Monument. The route would traverse 1.3 miles (six towers) on the valley floor, then travel southwest up the San Jacinto Mountains and through the rugged terrain of the National Monument. After dropping down from the mountains and leaving National Forest/National Monument lands, the route would continue northwest for 0.9 miles, passing through the unincorporated residential area known as Cabazon Estates and then paralleling Esperanza Avenue. Traveling west an additional two miles beyond Esperanza Avenue, the route would turn northwest and would pass between two parcels owned by the Morongo Indian Tribe. For approximately 1.1 miles, the alternative would traverse the City of Banning, north of and parallel to Porter Street within Smith Creek.

The route would continue west for one mile adjacent to and traversing Smith Creek, at which point it would traverse the northern boundary of the Potrero Area of Critical Environmental Concern (ACEC) and would be within the ACEC for approximately 1.7 miles. The alternative would cross Highland Springs Avenue (which is the boundary between the Cities of Banning and Beaumont) going west, and approximately 0.7 miles past Highway 79, the route would turn west-southwest and may traverse the northwest corner of the Lamb Canyon Agricultural Preserve.

Traveling southwest for approximately 2.6 miles, the route would cross Laborde Canyon and the adjacent open space areas, and would exit the canyon as it would cross Gilman Springs Road. Continuing southwest across the Ramona Expressway and Princess Ann Road, the route would travel outside of the northwest boundary of the City of San Jacinto and would cross the Colorado River Aqueduct and then the Lakeview Mountains where access roads already exist. The route would terminate at Valley Substation located within the unincorporated community of Romoland. The final 10 towers would be of "Tetra Tower" design to visually match the existing Devers-Valley No. 1 500 kV transmission line towers.

April 2006 1 DPV2 Project

Tribal Government Consultation List Southern California Edison Devers-Palo Verde II Transmission Line Project

Mr. Henry Duro Chairman San Manuel Band of Mission Indians P.O. Box 266 Patton, CA 92369

Ms. Mary Ann Martin Chairwoman Augustine Band of Mission Indians P.O. Box 846 Coachella, CA 92236

Mr. John James Chairman Cabazon Band of Mission Indians 84-245 Indio Springs Drive Indio, CA 92203-3449

Mr. Jerome Salgado, Sr. Chairman Cahuilla Band of Mission Indians P.O. Box 391760 Anza, CA 92539-1760

Mr. Maurice Lyons Chairman Morongo Band of Mission Indians 11581 Potrero Road Banning, CA 92220

Mr. Mark Macarro Chairman Pechanga Band of Mission Indians P.O. Box 2183 Temecula, CA 92593

Mr. Joseph Hamilton Representative Ramona Band of Mission Indians P.O. Box 391372 Anza, CA 92539 Mr. John Marcus Acting Tribal Chairman Santa Rosa Band of Mission Indians P.O. Box 609 Hemet, CA 92546

Mr. Robert Salgado, Sr. Spokesman Soboba Band of Luiseno Indians P.O. Box 487 San Jacinto, CA 92581

Mr. Richard Milanovich Chairman Agua Caliente Band of Cahuilla Indians 600 East Tahquitz Canyon Way Palm Springs, CA 92262

Tribal Government Consultation – Other Contacts Southern California Edison Devers-Palo Verde II Transmission Line Project

Mr. Richard Begay Tribal Historic Preservation Officer Director of Historic Preservation Agua Caliente Band of Cahuilla Indians 650 East Tahquitz Canyon Way Palm Springs, CA 92262

Ms. Margaret Parks
Director of Planning
Agua Caliente Band of Cahuilla Indians
650 East Tahquitz Canyon Way
Palm Springs, CA 92262

Mr. Thomas Davis Chief Planning and Development Officer Agua Caliente Band of Cahuilla Indians 650 East Tahquitz Canyon Way Palm Springs, CA 92262

Ms. Tia Chullakorn Environmental Coordinator Augustine Band of Mission Indians P.O. Box 846 Coachella, CA 92236

Mr. Judy Stapp Director Cultural Affairs Cabazon Band of Mission Indians 84-245 Indio Springs Drive Indio, CA 92203-3449

Mr. Bill Anderson Director Environmental Affairs Cabazon Band of Mission Indians 84-245 Indio Springs Drive Indio, CA 92203-3449

Mr. Anthony Madrigal, Jr. Director Environmental Affairs Cahuilla Band of Mission Indians P.O. Box 391760 Anza, CA 92539-1760 Ms. Karen Woodard Realty Administrator/Project Manager Morongo Planning and Economic Development Morongo Band of Mission Indians 245 North Murray Street Banning, CA 92220

Mr. Britt Wilson
Project Manager and Cultural Resources
Coordinator
Morongo Planning and Economic
Development
Morongo Band of Mission Indians
245 North Murray Street
Banning, CA 92220

Mr. Sam Dunlap Pechanga Band of Mission Indians P.O. Box 1391 Temecula, CA 92593

Mr. William Pink Cultural Resources Program Pechanga Band of Mission Indians 626 E. Old 2nd Street San Jacinto, CA 92583

Mr. Anthony Largo Ramona Band of Mission Indians 325 N. Western Ave Hemet, CA 92543

Ms. Ann Brierty GIS Coordinator San Manuel Band of Mission Indians 26569 Community Center Drive Highland, CA 92346

Ms. Bennae Calac Cultural Resources Coordinator Soboba Band of Luiseno Indians P.O. Box 369 Pauma Valley, CA 92061

Tribal Government Consultation – Other Contacts Southern California Edison Devers-Palo Verde II Transmission Line Project

Ms. Charlene Ryan Cultural Director Soboba Band of Luiseno Indians P.O. Box 487 San Jacinto, CA 92581

Ms. Niki Vandenburgh Special Projects Coordinator Soboba Band of Luiseno Indians P.O. Box 487 San Jacinto, CA 92581

Agency Contacts Southern California Edison Devers – Palo Verde Transmission Line Project

Ms. Sandra Arnold Archaeologist Bureau of Land Management Yuma Field Office 2555 E. Gila Ridge Road Yuma, AZ 85365

Ms. Cheryl Blanchard Archaeologist Bureau of Land Management Phoenix Field Office 2015 W. Deer Valley Road Phoenix, AZ 85027-2099

Ms. Billie Blanchard Project Manager State of California, Public Utilities Commission CEQA Unit 505 Van Ness Avenue San Francisco, CA 94102-3298

Ms. Camille Champion Bureau of Land Management Phoenix Field Office 2015 West Deer Valley Road Phoenix, AZ 85027

Mr. Steve Fusilier Project Manager Bureau of Land Management Yuma Field Office 2555 E. Gila Ridge Road Yuma, AZ 85365 Ms. Susan Goldberg Archaeologist Applied Earthworks 3292 East Florida, Suite A Hemet, CA 92544

Mr. John Kalish Associate Field Manager Bureau of Land Management Palm Springs and South Coast Field Office 600 West Garnet Avenue, P.O. Box 581260 North Palm Springs, CA 92258-1260

Mr. Claude Kirby Realty Specialist Bureau of Land Management Palm Springs and South Coast Field Office 600 West Garnet Avenue, P.O. Box 581260 North Palm Springs, CA 92258-1260

Mr. Thomas Taylor Archaeologist Southern California Edison Environment, Health and Safety Division Environment, Health and Safety, Quad 3A, GO-1 Rosemead, CA 91770

Mr. Negar Vahidi Senior Associate Aspen Environmental Group 30423 Canwood St., Suite 215 Agoura Hills, CA 92301



AUGUSTINE BAND OF CAHUILLA INDIANS

P.O. Box 846 · Coachella, CA 92236 · (760) 369-7171

Tribal Council Fax: (760) 369-7161 • Tribal Administration Fax: (760) 369-9061

Tribal Chairperson: Mary Ann Green

August 29, 2005

Gail Acheson Bureau of Land Management Palm Springs-South Coast Field Office 690 West Garnet Avenue P.O. Box 581260 North Palm Springs, CA 92258-1260

Proposed Projects – Blythe Energy Transmission Line Project, Desert Southwest Transmission Line Project, and Southern California Edgon

Devers-Palo Verde II Transmission Line Project

Dear Ms. Acheson:

Re:

Even though the proposed project is not located within the boundary of the Augustine Reservation, there is the potential that the development might impact properties of traditional religious and cultural significance to the Augustine Band.

The Augustine Band of Cahuilla Mission Indians is part of the Cahuilla Indians groups who live in south-central California. Historically the Cahuilla occupied most of the area, from the summit of the San Bernardino Mountains in the north to Borrego Springs and the Chocolate Mountains in the south, a portion of the Colorado Desert west of Orocopia Mountain to the east, and the San Jacinto Plain near Riverside and the eastern slopes of Palomar Mountain to the west.

Although we might not be aware of any Native American resources or sacred sites located at or near the project at this moment, the Tribe recommends that other tribes in the vicinity be contacted and that there should be a Native American Monitor on site during the ground breaking activities. In addition, the Tribe reserves the right to be notified of any potential discovery and requests that the follow-up of any finding on the site be submitted to the Tribe for further actions.

Should you have any questions, please do not hesitate to contact us.

Sincerely,

Sirirat Chullakorn

Environmental Coordinator



RECEIVED CAHUILLA TRIBAL ENVIRONMENTALLOPPIMENT

P.O. Box 391741 Anza, CA 925397 PM 2: 53 Ph: (951) 763-2631 Fax: (951) 763-2632

Email: environmental@example SOUTH COAST RESOURCE AREA

November 3, 2005

Gail Acheson Bureau of Land Management Palm Springs / South Coast Field Office 690 W. Garnet Avenue P.O. Box 581260 North Palm Springs, CA 92258

RE: Devers to Palo Verde No.2 Transmission Project (DPV2)

The Cahuilla Band of Indians require that there be a Native American Monitor on site during this project because of known and unknown sites in the proposed area of this project.

Sincerely,

Maurice Chacon

NIA

Cahuilla Environmental Assistant Director



Cabazon Band of Mission Indians <jstapp@cabazonindians-nsn.gov>
11/04/2005 04:42 PM

To <Rolla_Queen@ca.blm.gov>

CC

bcc

Subject Cabazon Band of Mission Indians notification

November 4, 2005

Dear Ms. Queen:


Re.: CACA-19705/8120 (CA660)P

The Cabazon Band of Mission Indians has no archival information on the above referenced site indicating cultural activity or that it may contain Native American burial or religious sites.

Thank you for your notification.

Sincerely,

Judy Stapp Director of Cultural Affairs Cabazon Band of Mission Indians 84-245 Indio Springs Parkway Indio, CA 92203



To <Rolla_Queen@ca.blm.gov>

CC

bcc

Subject new transmission lines

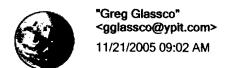
Good Afternoon Ms. Queen,

The Yavapai-Prescott Indian Tribe has received a notice on three proposed transmission lines, (Blythe, Desert Southwest, and Devers to PV). {CACA-19705/8120 (CA660)P} As the Arizona portion of the project is within the boundaries of traditional Yavapai territory, we would like to participate in the cultural resources and environmental review portions of the project. You can contact us as you make progress, have documents for us to review, Or when the time comes for us to try and identify TCPs in the project area.

Thank you for consulting with us on this project and we look forward to working with you.

Sincerely,

Greg Glassco Director, Cultural Resource Department Yavapai-Prescott Indian Tribe (928) 445-8790 x135



To <Rolla_Queen@ca.blm.gov>

CC

hcc.

Subject RE: new transmission lines

Hi Rolla,

I think from looking at the maps of the project, that the Yavapai-Prescott Indian Tribe is interested in only the Devers-Palo Verde II project, and NOT the other two projects in California, we defer to the closer tribes on those projects. Look forward to working with you.

Sincerely, Greg

----Original Message----

From: Rolla Queen@ca.blm.gov [mailto:Rolla_Queen@ca.blm.gov]

Sent: Monday, November 21, 2005 8:15 AM

To: Greg Glassco

Cc: John Kalish@ca,blm.gov

Subject: Re: new transmission lines

Greg,

Thanks for responding. We are still in the early stages for the Devers-Palo Verde II Project. I we will be back in touch soon about this project. Can I clarify that the Yavapai-Prescott Indian Tribe only has an interest in consultation on the Devers-Palo Verde II, or do you also want to be kept apprised of the other two transmission line projects in California?

thanks

Rolla

Rolla Queen, Archaeologist/Heritage Programs Palm Springs and South Coast Field Areas Bureau of Land Management 22835 Calle San Juan De Los Lagos Moreno Valley, CA 92553

Phone: 951.697.5386 Facsimile: 951.697.5299 email: rqueen@ca.blm.gov

> "Greg Glassco" <gglassco@ypit.co</pre>

11/18/2005 01:20

<Rolla_Queen@ca.blm.gov>

To

CC

Subject

PM

new transmission lines

Good Afternoon Ms. Queen,

The Yavapai-Prescott Indian Tribe has received a notice on three proposed transmission lines,

(Blythe, Desert Southwest, and Devers to PV). {CACA-19705/8120 (CA660)P} As the Arizona portion of the project is within the boundaries of traditional Yavapai territory,

we would like to participate in the cultural resources and environmental review portions of the project.

You can contact us as you make progress, have documents for us to review, Or when the time comes for us to try and identify TCPs in the project area.

Thank you for consulting with us on this project and we look forward to working with you.

Sincerely,

Greg Glassco Director, Cultural Resource Department Yavapai-Prescott Indian Tribe (928) 445-8790 x135



Rolla Queen/CASO/CA/BLM/DOI 11/30/2005 09:02 AM To "Greg Glassco" <gglassco@ypit.com>

CC

bcc

Subject Re: Devers to Palo Verde

Thanks, Greg,

I have that noted in my contacts database for these projects. Unless something unusual comes up, we will only send formal correspondence or notices to you regarding the Devers-Palo Verde 2 Project. These three projects are really complicated on the California side, and we are consulting with 27 tribes for all three projects in some form or another, especially where there is overlap in the lines. If something comes up on one of the other lines that I think you need to be aware of, I will let you know.

thanks

Rolla

Rolla Queen, Archaeologist/Heritage Programs Palm Springs and South Coast Field Areas Bureau of Land Management 22835 Calle San Juan De Los Lagos Moreno Valley, CA 92553 Phone: 951.697.5386

Facsimile: 951.697.5299 email: rqueen@ca.blm.gov

"Greg Glassco" <gglassco@ypit.com>



"Greg Glassco" <gglassco@ypit.com> 11/30/2005 07:32 AM

To <Rolla_Queen@ca.blm.gov>

CC

Subject Devers to Palo Verde

Hi Rolla,

I don't recall if I responded to your question yet.

The Yavapai-Prescott Indian Tribe only requests to be consulted

On the Devers to Palo Verde transmission line project,

For projects West of the Devers Substation,

We wish to defer to Tribes in that area or Tribes with an interest in that area.

We appreciate the information we have received so far,

And look forward to working with you on this project.

Sincerely,

Greg Glassoc

Yavapaí-Prescott Indian Tribe



Rolla Queen/CASO/CA/BLM/DOI 12/01/2005 09:46 AM

To John Kalish/CASO/CA/BLM/DOI

cc Claude Kirby/CASO/CA/BLM/DOI@BLM

bcc

Subject Tribal Consultation - Devers

John,

I talked to Roland Manakaja, Natural and Cultural Resources Director for the Havasupai Tribe today. They have asked to limit consultation to the Devers-Palo Verde Project in the future. I have made the changes in my contact database. This email documents my conversation with Mr. Manakaja.

Thanks

Rolla

Rolla Queen, Archaeologist/Heritage Programs Palm Springs and South Coast Field Areas Bureau of Land Management 22835 Calle San Juan De Los Lagos Moreno Valley, CA 92553

Phone: 951.697.5386 Facsimile: 951.697.5299 email: rqueen@ca.blm.gov

AGUA CALIENTE BAND OF CAHUILLA INDIANS

TRIBAL PLANNING & DEVELOPMENT

December 16, 2005

Ms. Billie Blanchard/John Kalish CALIFORNIA PUBLIC UTILITIES COMMISSION & BUREAU OF LAND MANAGEMENT c/o of Aspen Environmental Group 235 Montgomery Street, Suite 935 San Francisco, California 94104-3002

Re: NOP for Joint EIR/EIS for the Devers-Palo Verde No. 2 Transmission Line Project (DVP2) proposed by Southern California Edison

Dear Ms. Blanchard and Mr. Kalish:

Thank you for the opportunity to review and comment on the above-referenced document. Please note that the proposed alignment crosses the exterior boundaries of the Reservation.

In 1979, the Tribe adopted an ordinance that regulates the development of public utility projects within the Reservation. A review of the ordinance indicates that the project proponent would be required to secure approval of a conditional use permit (CUP) from the Tribe prior to construction of the project through the Reservation. As part of the CUP application, the project proponent is required to provide a written explanation of the direct benefit to be realized or gained by the Tribe or its members through allowing the project to use or cross lands within the exterior boundaries of the Reservation.

We request that a mitigation measure be added to the project requiring approval of a Tribal conditional use permit prior to construction of the project.

Very truly yours,

Themas J. Davis, AICP
Chief Planning Officer
AGUA CALIENTE BAND
OF CAHUILLA INDIANS

C: Tribal Council
Gary Stopp, Chief of Staff
Kim Snyder, Superintendent – BIA Palm Springs Agency





Aspen Environmental Group

235 Montgomery Street, Suite 935 San Francisco CA 94104-3002 Telephone: (415) 955-4775

Fax: (415) 955-4776

Mark Tangard email: MTangard@AspenEG.com

20/10

FAX TRANSMITTAL

To:

Billie Blanchard

John Kalish

FROM:

Mark Tangard

RE:

Comment letter recd today from

Agua Caliente Band of Cahuila Indians

DATE:

12/22/05

This transmission consists of 2 pages (including this cover page)

White Mountain Apache Tribe Historic Preservation Office PO Box 507, Fort Apache, AZ 85941 1(928) 338-3033 / fax: 338-6055

	John Kalish / Billie Blanchard, BLM/CPUC January 5, 2006
Proposed project:	Devers-Palo Verde No. 2 Transmission Line Project.
•••••	••••••••••••••••••••••••
receiving information	Apache Tribal Historic Preservation Office (THPO) appreciates n on the proposed project, dated <u>January 03, 2006</u> . In regards to the checked items below.
implementation result Apache cultural affilition. The proposed importance to the Whitelensity historical proposed entnohistorical study Resource Director is The proposed cultural or historical study.	eed to send additional information — unless project planning or its in the discovery of sites or items having known or suspected iations. Project is located within an area of probable cultural or historical nite Mountain Apache Tribe (WMAT). As part of the effort to operties that maybe affected by the project we recommend an and interviews with Apache elders. Ramon Riley, the Cultural the contact person at (928) 338-4625. project is located within or adjacent to a known historic property of importance to the WMAT and will most likely result in adverse ty. Please refrain from further steps in project planning or
Transmission Line Proceed with a finding discovery all project to address such issues	ontinued collaboration in the preservation of places of cultural and
Sincerely,	
Mark T. Altaha Fribal Historic Pres White Mountain Ap	



John Kalish/CASO/CA/BLM/DOI 01/05/2006 01:46 PM

To Rolla Queen/CASO/CA/BLM/DOI@BLM

cc

bcc

Subject Fw: DPV2 Scoping Cmt recd today

---- Forwarded by John Kalish/CASO/CA/BLM/DOI on 01/05/2006 01:46 PM ----



"Negar Vahidi" <nvahidi@aspeneg.com> 01/05/2006 12:51 PM

To "Claude Kirby" <Claude_Kirby@ca.blm.gov>, "John Kalish"

<

CC

Subject FW: DPV2 Scoping Cmt recd today

FYI.

----Original Message----

From: Devers-Palo Verde #2 Transmission Project [mailto:dpv2@aspeneg.com]

Sent: Thursday, January 05, 2006 12:39 PM

To: bcb@cpuc.ca.gov; 'Sandra Alarcón-Lopez'; 'Negar Vahidi'

Cc: 'Susan Lee'

Subject: DPV2 Scoping Cmt recd today

Attached. -MT

From: Mark Altaha [mailto:markaltaha@wmat.nsn.us]

Sent: Thursday, January 05, 2006 8:47 AM

To: dpv2@aspeneg.com

Subject: Dever-Palo Verde No. 2 Transmission Line Project

John Kalish / Billie Blanchard - BLM/CPUC c/o Aspsen Environmnetal Group

Please refer to the attached letter in regards to the above proposed project. Feel free to address further with our office, issues and/or concerns you may have regarding the project.

Thank you,

Mark T. Altaha White Mountain Apache Tribe



Historic Preservation Officer confernation-letter.doc