

Figure 5. Fairfield ILA Surrounding Land Use Map

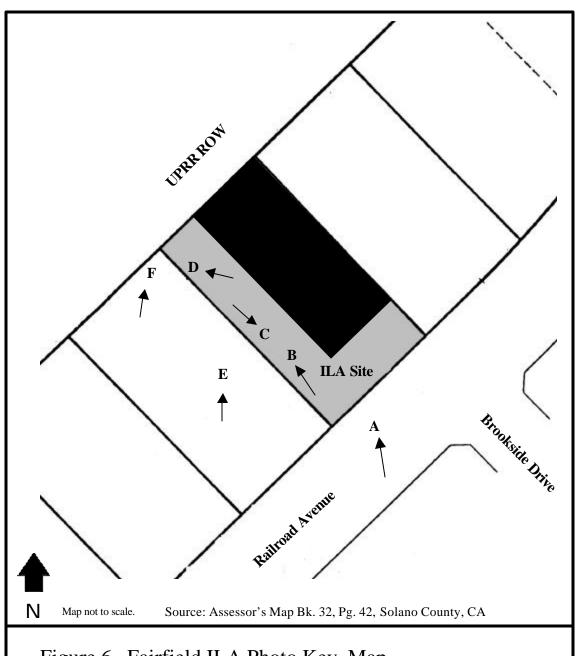


Figure 6. Fairfield ILA Photo Key Map

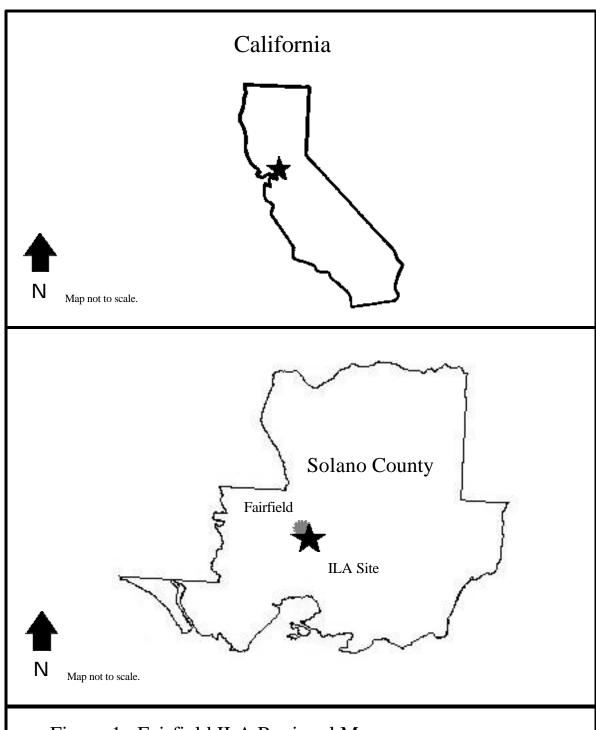


Figure 1. Fairfield ILA Regional Map.



Photo A. Facing North. The proposed Fairfield ILA site.



Photo B. Facing Northwest. The site has twenty-two parking spaces on the southwest side of the building. A dumpster is visible to the left of center behind the eucalyptus trees.



Photo C. Facing Southeast. Tapestry homes, a relatively new single-family home development, is visible in the background.




Photo D. Facing West. The back end of the property has an eight-foot tall wooden fence with barbed wires. The UP ROW is immediately behind the fence and Vaca Ridge is visible in the distance.



Photo E. Facing North. This vacant lot is adjacent to the site. Note the footpath through this site.



Photo F. Facing Northeast.