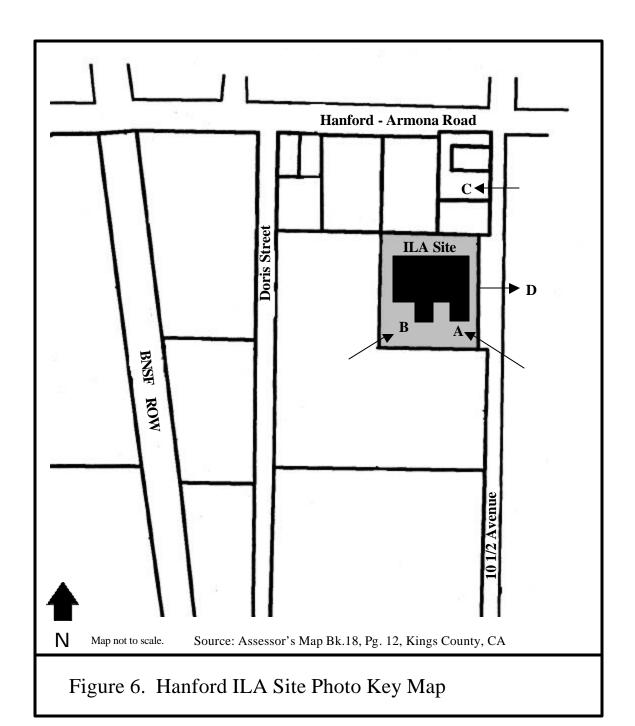


Figure 5. Hanford ILA Site Surrounding Land Use Map



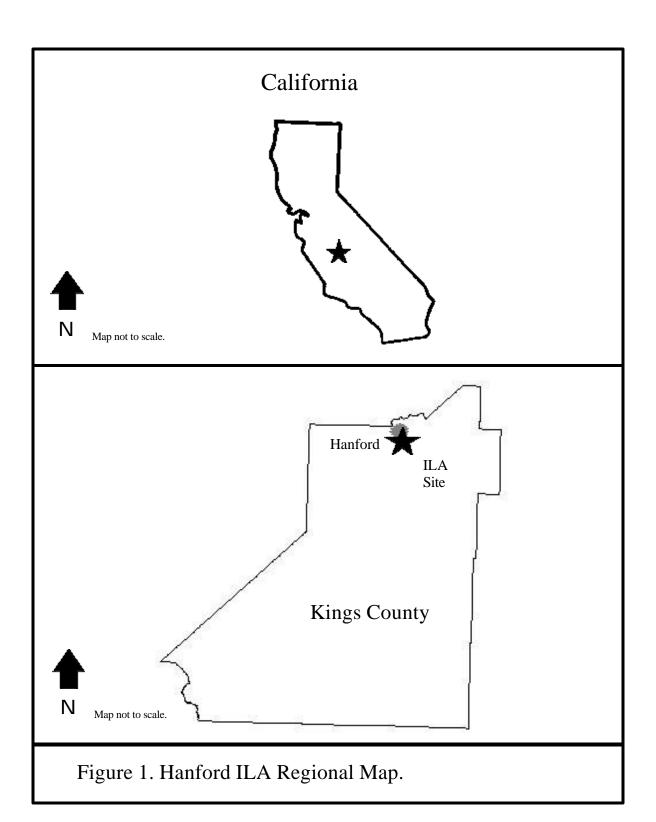




Photo A. Overall View of Site. Note the landscaping along the building.



Photo B. Rear View of Site. Note the remaining equipment from previous use.




Photo C. View of Uses to North. Note the inconsistency of theme with the site.



**Photo D. View of Use to East.** Note that this use is similar in theme with the proposed use.