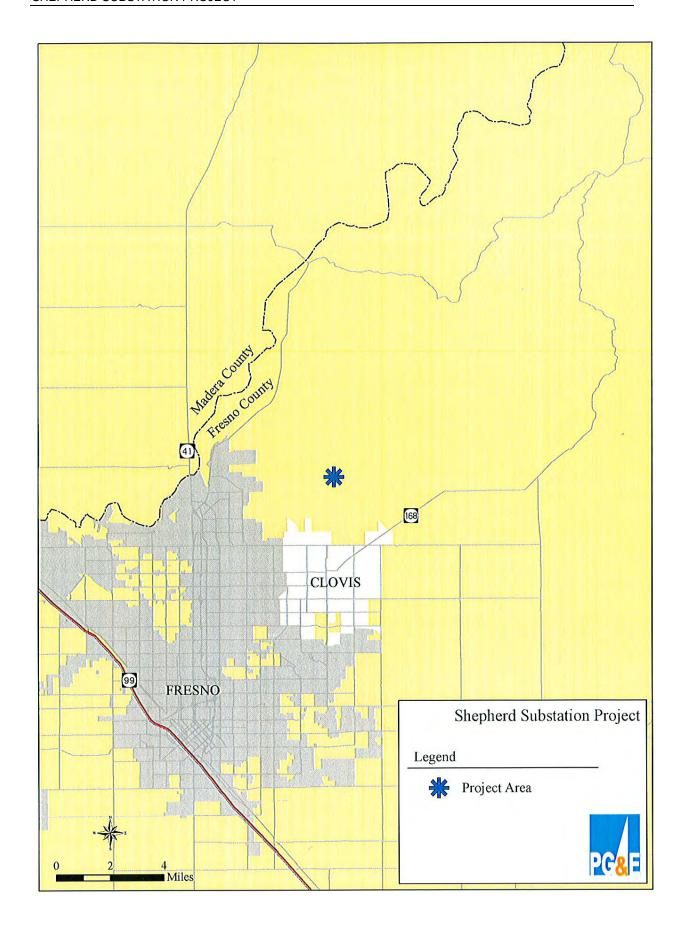
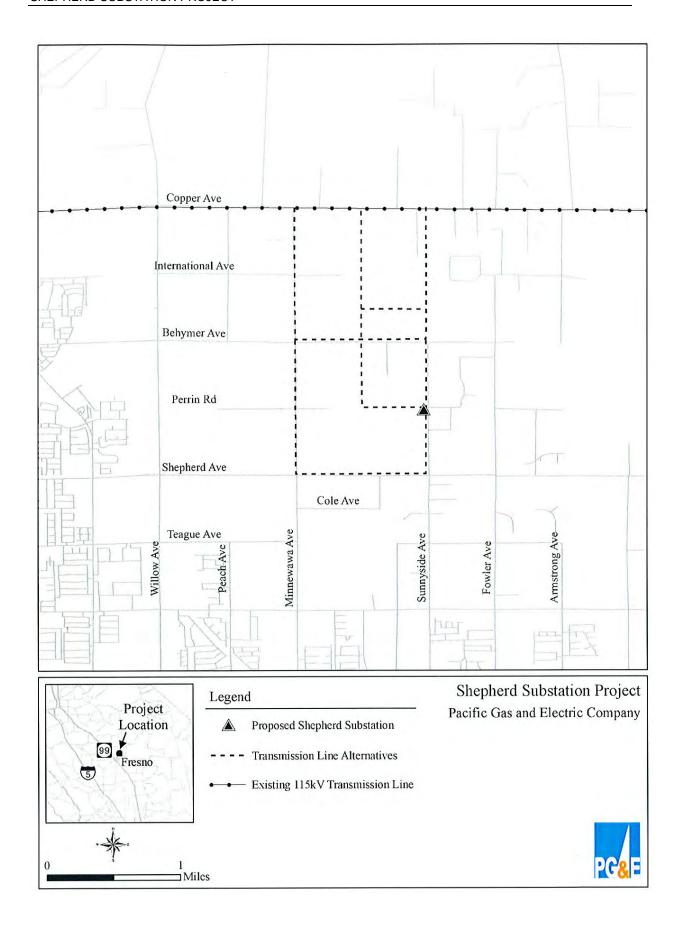
APPENDIX B: CORRESPONDENCE WITH NATIVE AMERICANS

TRIBAL CONSULTATION CORRESPONDENCE

E.1 Sample Tribal Consultation Letter







E.2 Native American Heritage Commission Letter

STATE DE CALICORNIA

Arnold Schwarzeneador, Governar,

NATIVE AMERICAN HERITAGE COMMISSION

915 CAPITOL MALL, ROOM 984
SACRAMENTO, CA 95814
(916) 669-9251
Fax (916) 657-5590
Web 916 9000 mahc. ca.goy
da_nahc@pacbell.net



December 22, 2008

Mr. Everett Bassett

TRANSCON ENVIRONMENTAL

3740 E. Southern Avenue, Suite 218

Mesa, Arizona 85206

Sent by FAX to 480-807-0068 No. Pages: 3

Re: Request for a Sacred Lands File records search for Shepherd Substation Project located north of Clovis and southeast of Friant in Fresno County, California

Dear Mr. Bossett.

The Native American Heritage Commission was able to perform a record search of its Sacred Lands File (SLF) for the affected project area (APE). The SLF search failed to Indicate the presence of numerous Native American cultural resources in the project area (APE or 'area of potential effect). The absence of an archaeological or historical resource does not indicate that it does not exist. Lack of surface evidence of archaeological resources does not preclude the existence of archaeological resources. A Native American tirbe or individual may be the only source of a cultural resource.

Early consultation with Native American tribes in your area is the best way to avoid unanticipated discoveries once a project is underway. Enclosed are the names of the nearest tribes that may have knowledge of cultural resources in the project area. We recommend that you contect the other persons on the attached <u>list of Native American contacts</u>. They may have specific knowledge as to whether or not the known cultural resources identified may be at-risk by the proposed project

Lead agencies should consider avoidance, as defined in Section 15370 of the California Environmental Quality Act (CEQA) when significant cultural resources could be affected by a project. Also, Public Resources Code Section 5097.98 and Health & Sefety Code Section 7050.5 provide for provisions for accidentally discovered archeological resources during construction and mandate the processes to be followed in the event of an accidental discovery of any human remains in a project location other than a 'dedicated cemetery. Discussion of these should be included in your environmental documents, as appropriate.

If you have any questions about this response to your request, please do not hesitate to

centact me at (9/16) 653-625;

Dave Singleton Program Analyst

Attachment: Native American Contact List

Native American Contacts Fresno County December 22, 2008

Big Sandy Rancheria of Mono Indians

Connie Lewis, Chairperson

P.O. Box 337 / 7302 Rancheria Western Mono

Auberry . CA 93602 cl@bigsandyrancheria.com

(559) 855-4003 (559) 855-4129 Fax

Cold Springs Rancherla of Mono Indians

Travis Coleman, Chairperson

P.O. Box 209

Mono

Mono

Yokuts

Tollhouse

. CA 93667

tcoleman@ca.ihs.gov (559) 855-5043 559-855-4445 - FAX

North Fork Mono Tribe Ron Goode, Chairperson

13396 Tollhouse Road

. CA 93619 Clovis

eagleye@cuip.net (559) 299-3729 Home Dumna Wo-Wah Tribal Goverment

Keith F. Turner, Tribal Contact

P.O. Box 306

Dumna/Foothill

Choinumni/Foothill

, CA 93602 Auberry Mono

(559) 855-3128 Home (559) 696-0191 (Cell)

Traditional Choinumni Tribe

Angie Osborne

2787 N Piedra Road

. CA 93657 Sanger

(559) 787-3336

Sierra Nevada Native American Coalition Lawrence Bill, Interim Chairperson

P.O. 125

Mono

. CA 93621 Foothill Yokuts Dunlap

(559) 338-2354

Table Mountain Rancheria Lee Ann Walker Grant, Chairperson

P.O. Box 410 . CA 93626-0177

Friant (559) 822-2587

(559) 822-2693 FAX

Choinumni Tribe: Choinumni/Mono

Lorrie Planas

2736 Palo Alto Choinumni

, CA 93611 Clovis Mono

This list is current only as of the date of this document.

Distribution of this list does not relieve any person of statutory responsibility as defined in Section 7050.5 of the Health and Salaty Code, Section 5097.94 of the Public Resources Code and Section 5097.98 of the Public Resources Code.

This list is only applicable for contacting local Native Americans with regard to cultural resources for the proposed Pacific Gas and Electric Company's Shoperd Substation Project located north of Clovis and southeast of Frient in Freeto County, California for which a Secred Lands File search and Native American Contacts list were requested.

Native American Contacts Fresno County December 22, 2008

Kings River Choinumni Farm Tribe John Davis, Chairman

1064 Oxford Avenue Foothill Yokuts Clovis , CA 93612-2211 Choinumni

559-324-9908

Dumna Tribal Government
Jim Redmoon - Cultural Resources Representative
1305 E. Sussex Way Dumna/Foothill
Fresno CA 93704 Choinumni
559-241-0226

Kings River Cholnumni Farm Tribe

Stan Alec

2248 Vartikian Foothill Yokuts Clovis , CA 93611 Choinumni

559-297-1787 559-647-3227 - cell

The Choinumni Tribe of Yokuts Rosemary Smith, Chalrperson

1505 Barstow Choinumni Clovis , CA 96311 Choinumni Foothill YoKut

monoclovis@yahoo.com

559-862-5757

This tist is current only as of the date of this document.

Distribution of this list does not relieve any person of statutory responsibility as defined in Section 7050.5 of the Health and Safety Code, Section 5097.94 of the Public Resources Code and Section 5097.98 of the Public Resources Code.

This list is only applicable for contacting local Native Americans with regard to cultural resources for the propered Pacific Gas and Electric Company's Shepord Substation Project located north of Clovio and coulteset of Frient in France County, California for which a Secred Lands File search and Native American Contacts list were requested.

NATIVE AMERICAN HERITAGE COMMISSION

915 CAPITOL MALL, ROOM 364 SACRAMENTO, CA 95814 (916) 653-6251 Fax (916) 657-5390 Web Site <u>www.nahc.ca.gov</u> ds_nahc@pacbell.net



March 26, 2012

Mr. Everett Bassett

Terecom, Inc.

3740 E. Southern Avenue, Suite 218 Mesa, AZ 85206

Sent by U.S. Mail

Re:

Sacred Lands File Search and Native American Contacts list for the <u>"Pacific Gas & Electric (PG&E) Shepherd Substation Project;"</u> located in the Fresno area; Fresno County, California;

Dear Mr. Bassett:

The Native American Heritage Commission (NAHC) conducted a Sacred Lands File search of the 'area of potential effect,' (APE) based on the USGS coordinates provided and **Native American cultural resources** were not identified in the project area of potential effect (e.g. APE): you specified. Also, please note; the NAHC Sacred Lands Inventory is not exhaustive and does not preclude the discovery of cultural resources during any project groundbreaking activity.

California Public Resources Code §§5097.94 (a) and 5097.96 authorize the NAHC to establish a Sacred Land Inventory to record Native American sacred sites and burial sites. These records are exempt from the provisions of the California Public Records Act pursuant to. California Government Code§6254 (r). The purpose of this code is to protect such sites from vandalism, theft and destruction.

In the 1985 Appellate Court decision (170 Cal App 3rd 604), the court held that the NAHC has jurisdiction and special expertise, as a state agency, over affected Native American resources, impacted by proposed projects including archaeological, places of religious significance to Native Americans and burial sites

The California Environmental Quality Act (CEQA – CA Public Resources Code §§ 21000-21177, amendments effective 3/18/2010) requires that any project that causes a substantial adverse change in the significance of an historical resource, that includes archaeological resources, is a 'significant effect' requiring the preparation of an Environmental Impact Report (EIR) per the CEQA Guidelines defines a significant impact on the environment as 'a substantial, or potentially substantial, adverse change in any of physical conditions within an area affected by the proposed project, including … objects of historic or aesthetic significance." In order to comply with this provision, the lead agency is required to assess whether the project will have an adverse impact on these resources within the 'area of potential effect (APE), and if so, to mitigate that effect. CA Government Code §65040.12(e) defines "environmental justice" provisions and is applicable to the environmental review processes.

Early consultation with Native American tribes in your area is the best way to avoid unanticipated discoveries once a project is underway. Local Native Americans may have knowledge of the religious and cultural significance of the historic properties of the proposed project for the area (e.g. APE). Consultation with Native American communities is also a matter of environmental justice as defined by California Government Code §65040.12(e). We urge consultation with those tribes and interested Native Americans on the list the NAHC has attached in order to see if your proposed project might impact Native American cultural resources. Lead agencies should consider avoidance as defined in §15370 of the CEQA Guidelines when significant cultural resources as defined by the CEQA Guidelines §15064.5 (b)(c)(f) may be affected by a proposed project. If so, Section 15382 of the CEQA Guidelines defines a significant impact on the environment as "substantial," and Section 2183.2 which requires documentation, data recovery of cultural resources.

The 1992 Secretary of the Interiors Standards for the Treatment of Historic Properties were revised so that they could be applied to all historic resource types included in the National Register of Historic Places and including cultural landscapes. Also, federal Executive Orders Nos. 11593 (preservation of cultural environment), 13175 (coordination & consultation) and 13007 (Sacred Sites) are helpful, supportive guides for Section 106 consultation. The aforementioned Secretary of the Interior's Standards include recommendations for all 'lead agencies' to consider the historic context of proposed projects and to "research" the cultural landscape that might include the 'area of potential effect.'

Partnering with local tribes and interested Native American consulting parties, on the NAHC list, should be conducted in compliance with the requirements of federal NEPA (42 U.S.C 4321-43351) and Section 106 4(f), Section 110 (f)(k) of federal NHPA (16 U.S.C. 470 et seq), 36 CFR Part 800.3 (f) (2) & .5, the President's Council on Environmental Quality (CSQ, 42 U.S.C 4371 et seq. and NAGPRA (25 U.S.C. 3001-3013) as appropriate. The 1992 Secretary of the Interiors Standards for the Treatment of Historic Properties were revised so that they could be applied to all historic resource types included in the National Register of Historic Places and including cultural landscapes. Also, federal Executive Orders Nos. 11593 (preservation of cultural environment), 13175 (coordination & consultation) and 13007 (Sacred Sites) are helpful, supportive guides for Section 106 consultation. The NAHC remains concerned about the limitations and methods employed for NHPA Section 106 Consultation.

Also, California Public Resources Code Section 5097.98, California Government Code §27491 and Health & Safety Code Section 7050.5 provide for provisions for accidentally discovered archeological resources during construction and mandate the processes to be followed in the event of an accidental discovery of any human remains in a project location other than a 'dedicated cemetery', another important reason to have Native American Monitors on board with the project.

To be effective, consultation on specific projects must be the result of an ongoing relationship between Native American tribes and lead agencies, project proponents and their contractors, in the opinion of the NAHC. An excellent way to reinforce the relationship between a project and local tribes is to employ Native American Monitors in all phases of proposed projects including the planning phases.

Confidentiality of "historic properties of religious and cultural significance" may also be protected under Section 304 of he NHPA or at the Secretary of the Interior discretion if not eligible for listing on the National Register of Historic Places. The Secretary may also be advised by the federal Indian Religious Freedom Act (cf. 42 U.S.C., 1996) in issuing a decision

on whether or not to disclose items of religious and/or cultural significance identified in or near the APE and possibility threatened by proposed project activity.

If you have any questions about this response to your request, please do not hesitate to contact me at (916) \$53-6251.

Sincerely,

Dave Singleton

Attachment: Native American Contact List

Native American Contacts

Fresno County March 26, 2012

Big Sandy Rancheria of Mono Indians Liz Hutchins Kipp, Chairperson

P.O. Box 337 / 37302

Western Mono

Auberry

, CA 93602

ck@bigsandyrancheria.com

(559) 855-4003

(559) 855-4129 Fax

Table Mountain Rancheria

Bob Pennell, Cultural Resources Director

P.O. Box 410

Yokuts

Friant

, CA 93626-0177

(559) 325-0351

(559) 217-9718 - cell

(559) 325-0394 FAX

Cold Springs Rancheria of Mono Indians Robert Marquez, Chairperson

P.O. Box 209

Mono

Tollhouse

, CA 93667

(559) 855-5043

559-855-4445 - FAX

Kings River Choinumni Farm Tribe

John Davis, Chairman

1064 Oxford Avenue

Foothill Yokuts

Clovis

, CA 93612-2211

Choinumni

(559) 307-6430

Sierra Nevada Native American Coalition Lawrence Bill, Interim Chairperson

P.O. 125

Mono

Dunlap

, CA 93621

Foothill Yokuts

(559) 338-2354

Choinumni

Dunlap Band of Mono Historical Preservation Soc

Mandy Marine, Board Chairperson P.O Box 18 Mono

Dunlap

, CA 93621

, CA 93720

mandy_marine@hotmail.

com

559-274-1705

Choinumni Tribe; Choinumni/Mono

Lorrie Planas

2736 Palo Alto

Choinumni

Clovis

, CA 93611

Mono

Chowchilla Tribe of Yokuts

Jerry Brown

10553 N. Rice Road

North Valley Yokuts

Fresno , 559-434-3160

This list is current only as of the date of this document.

Distribution of this list does not relieve any person of the statutory responsibility as defined in Section 7050.5 of the Health and Safety Code, Section 5097.94 of the Public Resources Code and Section 5097.98 of the Public Resources Code.

This list is applicable for contacting local Native Americans with regard to cultural resources for the proposed Shepherd Substation Project of the Pacific Gas & Electric Company; located in the Fresno area of Fresno County, California for which a Sacred Lands File search and Native American Contacts list were requested.

Native American Contacts

Fresno County March 26, 2012

The Choinumni Tribe of Yokuts Rosemary Smith, Chairperson

1505 Barstow

Choinumni

Clovis

, CA 96311

Foothill YoKut

monoclovis@yahoo.com

Frank Marquez

P.O. Box 565

Mono

Friant

, CA 93626

Foothill Yokut

francomarquez@pmr.org

559-213-6543 - cell

559-822-3785

Santa Rosa Tachi Rancheria Lalo Franco, Cultural Coordinator

P.O. Box 8

Tachi

Lemoore

, CA 93245

Tache

(559) 924-1278 - Ext. 5

Yokut

(559) 924-3583 - FAX

This list is current only as of the date of this document.

Distribution of this list does not relieve any person of the statutory responsibility as defined in Section 7050.5 of the Health and Safety Code, Section 5097.94 of the Public Resources Code and Section 5097.98 of the Public Resources Code.

This list is applicable for contacting local Native Americans with regard to cultural resources for the proposed Shepherd Substation Project of the Pacific Gas & Electric Company; located in the Fresno area of Fresno County, California for which a Sacred Lands File search and Native American Contacts list were requested.



Mailing Address 1455 E. Shaw Ave. Fresno, CA 93710 Tel: (559) 263.5834 Mobile: (559) 513.9481 Email: wmn3@PGE.com

April 5, 2012

Connie Lewis, Chairperson Big Sandy Rancheria of Mono Indians PO Box 337 Auberry, CA 93602

RE: PG&E Shepherd Substation Project Distribution Circuits

Dear Ms. Lewis:

The purpose of this letter is to solicit any information or comments your community might have regarding cultural resources or other areas of concern within or near PG&E's proposed Shepherd Substation Project Distribution Circuits in Clovis and Fresno County (see enclosed map). The project involves constructing approximately 2.5 miles of new buried 21 kV and 12 kV distribution lines from the proposed substation to intercept existing distribution circuits along Shepherd Avenue and Sunnyside Avenue. In addition, approximately one mile of existing distribution line along Sunnyside Avenue will be reconductored and located on new wood poles.

Approval by the California Public Utilities Commission (CPUC) is required and California Environmental Quality Act (CEQA) analyses, including Tribal consultation, are being conducted. PG&E has retained Transcon Environmental to conduct the evaluation and to do an archaeological survey of the portions subject to disturbance.

Coordination with the Native American Heritage Commission (NAHC) has been conducted and NAHC recommended that your community be contacted. The project area is located within T12S, R21E, Sections 20, 21, 28, and 29 on the Clovis, CA 7.5-minute USGS quadrangles.

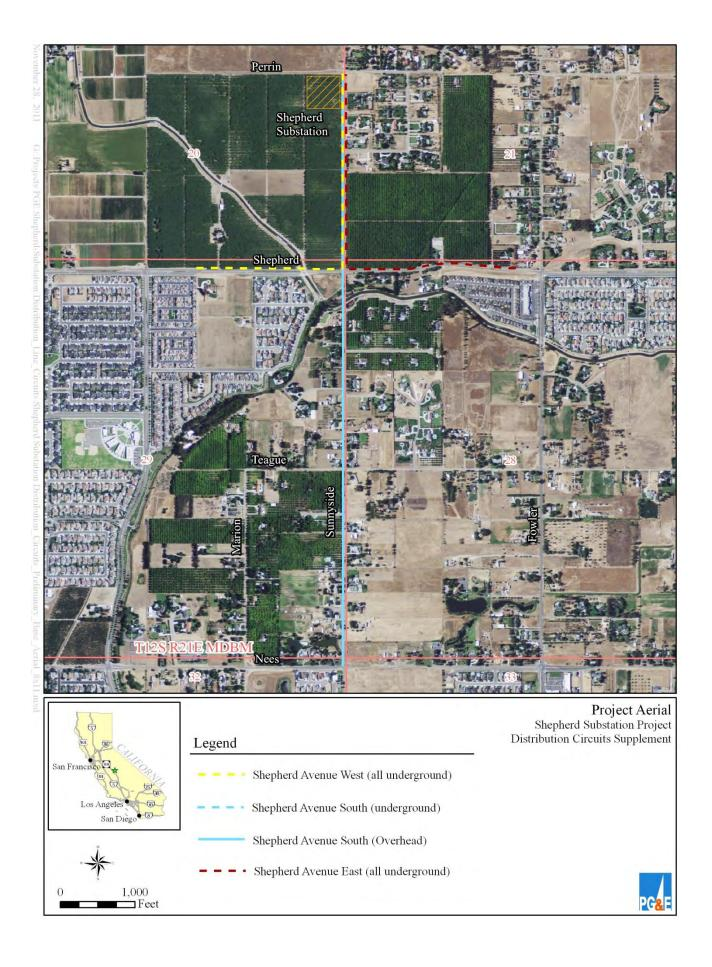
Please let us know if you have any concerns with the project. Any other information that you can provide for this project area would also be helpful. If you have any questions or comments, please feel free to contact me at 559-263-5834 or wmn3@pge.com.

Sincerely,

Wendy M. Nettles

Sr. Cultural Resources Specialist

Wend, M. Att





Mailing Address 1455 E. Shaw Ave. Fresno, CA 93710 Tel: (559) 263.5834 Mobile: (559) 513.9481 Email: wmn3@PGE.com

April 5, 2012

Travis Coleman, Chairperson Cold Springs Rancheria of Mono Indians PO Box 209 Tollhouse, CA 93667

RE: PG&E Shepherd Substation Project Distribution Circuits

Dear Mr. Coleman:

The purpose of this letter is to solicit any information or comments your community might have regarding cultural resources or other areas of concern within or near PG&E's proposed Shepherd Substation Project Distribution Circuits in Clovis and Fresno County (see enclosed map). The project involves constructing approximately 2.5 miles of new buried 21 kV and 12 kV distribution lines from the proposed substation to intercept existing distribution circuits along Shepherd Avenue and Sunnyside Avenue. In addition, approximately one mile of existing distribution line along Sunnyside Avenue will be reconductored and located on new wood poles.

Approval by the California Public Utilities Commission (CPUC) is required and California Environmental Quality Act (CEQA) analyses, including Tribal consultation, are being conducted. PG&E has retained Transcon Environmental to conduct the evaluation and to do an archaeological survey of the portions subject to disturbance.

Coordination with the Native American Heritage Commission (NAHC) has been conducted and NAHC recommended that your community be contacted. The project area is located within T12S, R21E, Sections 20, 21, 28, and 29 on the Clovis, CA 7.5-minute USGS quadrangles.


Please let us know if you have any concerns with the project. Any other information that you can provide for this project area would also be helpful. If you have any questions or comments, please feel free to contact me at 559-263-5834 or wmn3@pge.com.

Sincerely,

Wendy M. Nettles

Sr. Cultural Resources Specialist

Wend, M. Att





Mailing Address 1455 E. Shaw Ave. Fresno, CA 93710 Tel: (559) 263.5834 Mobile: (559) 513.9481 Email: wmn3@PGE.com

April 5, 2012

Ron Goode, Chairperson North Fork Mono Tribe 13396 Tollhouse Road Clovis, CA 93619

RE: PG&E Shepherd Substation Project Distribution Circuits

Dear Mr. Goode:

The purpose of this letter is to solicit any information or comments your community might have regarding cultural resources or other areas of concern within or near PG&E's proposed Shepherd Substation Project Distribution Circuits in Clovis and Fresno County (see enclosed map). The project involves constructing approximately 2.5 miles of new buried 21 kV and 12 kV distribution lines from the proposed substation to intercept existing distribution circuits along Shepherd Avenue and Sunnyside Avenue. In addition, approximately one mile of existing distribution line along Sunnyside Avenue will be reconductored and located on new wood poles.

Approval by the California Public Utilities Commission (CPUC) is required and California Environmental Quality Act (CEQA) analyses, including Tribal consultation, are being conducted. PG&E has retained Transcon Environmental to conduct the evaluation and to do an archaeological survey of the portions subject to disturbance.

Coordination with the Native American Heritage Commission (NAHC) has been conducted and NAHC recommended that your community be contacted. The project area is located within T12S, R21E, Sections 20, 21, 28, and 29 on the Clovis, CA 7.5-minute USGS quadrangles.


Please let us know if you have any concerns with the project. Any other information that you can provide for this project area would also be helpful. If you have any questions or comments, please feel free to contact me at 559-263-5834 or wmn3@pge.com.

Sincerely,

Wendy M. Nettles

Sr. Cultural Resources Specialist

Wend, M. Att





Mailing Address 1455 E. Shaw Ave. Fresno, CA 93710 Tel: (559) 263.5834 Mobile: (559) 513.9481 Email: wmn3@PGE.com

April 5, 2012

Lee Ann Walker Grant, Chairperson Table Mountain Rancheria PO Box 410 Friant, CA 93626-0177

RE: PG&E Shepherd Substation Project Distribution Circuits

Dear Ms. Grant:

The purpose of this letter is to solicit any information or comments your community might have regarding cultural resources or other areas of concern within or near PG&E's proposed Shepherd Substation Project Distribution Circuits in Clovis and Fresno County (see enclosed map). The project involves constructing approximately 2.5 miles of new buried 21 kV and 12 kV distribution lines from the proposed substation to intercept existing distribution circuits along Shepherd Avenue and Sunnyside Avenue. In addition, approximately one mile of existing distribution line along Sunnyside Avenue will be reconductored and located on new wood poles.

Approval by the California Public Utilities Commission (CPUC) is required and California Environmental Quality Act (CEQA) analyses, including Tribal consultation, are being conducted. PG&E has retained Transcon Environmental to conduct the evaluation and to do an archaeological survey of the portions subject to disturbance.

Coordination with the Native American Heritage Commission (NAHC) has been conducted and NAHC recommended that your community be contacted. The project area is located within T12S, R21E, Sections 20, 21, 28, and 29 on the Clovis, CA 7.5-minute USGS quadrangles.


Please let us know if you have any concerns with the project. Any other information that you can provide for this project area would also be helpful. If you have any questions or comments, please feel free to contact me at 559-263-5834 or wmn3@pge.com.

Sincerely,

Wendy M. Nettles

Sr. Cultural Resources Specialist

Wend, M. Att





Mailing Address 1455 E. Shaw Ave. Fresno, CA 93710 Tel: (559) 263.5834 Mobile: (559) 513.9481 Email: wmn3@PGE.com

April 5, 2012

Keith F. Turner, Tribal Contact Dumma Wo-Wah Tribal Government PO Box 306 Auberry, CA 93602

RE: PG&E Shepherd Substation Project Distribution Circuits

Dear Mr. Turner:

The purpose of this letter is to solicit any information or comments your community might have regarding cultural resources or other areas of concern within or near PG&E's proposed Shepherd Substation Project Distribution Circuits in Clovis and Fresno County (see enclosed map). The project involves constructing approximately 2.5 miles of new buried 21 kV and 12 kV distribution lines from the proposed substation to intercept existing distribution circuits along Shepherd Avenue and Sunnyside Avenue. In addition, approximately one mile of existing distribution line along Sunnyside Avenue will be reconductored and located on new wood poles.

Approval by the California Public Utilities Commission (CPUC) is required and California Environmental Quality Act (CEQA) analyses, including Tribal consultation, are being conducted. PG&E has retained Transcon Environmental to conduct the evaluation and to do an archaeological survey of the portions subject to disturbance.

Coordination with the Native American Heritage Commission (NAHC) has been conducted and NAHC recommended that your community be contacted. The project area is located within T12S, R21E, Sections 20, 21, 28, and 29 on the Clovis, CA 7.5-minute USGS quadrangles.


Please let us know if you have any concerns with the project. Any other information that you can provide for this project area would also be helpful. If you have any questions or comments, please feel free to contact me at 559-263-5834 or wmm3@pge.com.

Sincerely,

Wendy M. Nettles

Sr. Cultural Resources Specialist

Wend, M. Att





Mailing Address 1455 E. Shaw Ave. Fresno, CA 93710 Tel: (559) 263.5834 Mobile: (559) 513.9481 Email: wmn3@PGE.com

April 5, 2012

Ms. Angie Osborne Traditional Choinumni Tribe 2787 North Piedra Road Sanger, CA 93657

RE: PG&E Shepherd Substation Project Distribution Circuits

Dear Ms. Osborne:

The purpose of this letter is to solicit any information or comments your community might have regarding cultural resources or other areas of concern within or near PG&E's proposed Shepherd Substation Project Distribution Circuits in Clovis and Fresno County (see enclosed map). The project involves constructing approximately 2.5 miles of new buried 21 kV and 12 kV distribution lines from the proposed substation to intercept existing distribution circuits along Shepherd Avenue and Sunnyside Avenue. In addition, approximately one mile of existing distribution line along Sunnyside Avenue will be reconductored and located on new wood poles.

Approval by the California Public Utilities Commission (CPUC) is required and California Environmental Quality Act (CEQA) analyses, including Tribal consultation, are being conducted. PG&E has retained Transcon Environmental to conduct the evaluation and to do an archaeological survey of the portions subject to disturbance.

Coordination with the Native American Heritage Commission (NAHC) has been conducted and NAHC recommended that your community be contacted. The project area is located within T12S, R21E, Sections 20, 21, 28, and 29 on the Clovis, CA 7.5-minute USGS quadrangles.


Please let us know if you have any concerns with the project. Any other information that you can provide for this project area would also be helpful. If you have any questions or comments, please feel free to contact me at 559-263-5834 or wmn3@pge.com.

Sincerely,

Wendy M. Nettles

Sr. Cultural Resources Specialist

Wend, M. Att





Mailing Address 1455 E. Shaw Ave. Fresno, CA 93710 Tel: (559) 263.5834 Mobile: (559) 513.9481 Email: wmn3@PGE.com

April 5, 2012

Lawrence Bill, Interim Chairperson Sierra Nevada Native American Coalition PO Box 125 Dunlap, CA 93621

RE: PG&E Shepherd Substation Project Distribution Circuits

Dear Mr. Bill:

The purpose of this letter is to solicit any information or comments your community might have regarding cultural resources or other areas of concern within or near PG&E's proposed Shepherd Substation Project Distribution Circuits in Clovis and Fresno County (see enclosed map). The project involves constructing approximately 2.5 miles of new buried 21 kV and 12 kV distribution lines from the proposed substation to intercept existing distribution circuits along Shepherd Avenue and Sunnyside Avenue. In addition, approximately one mile of existing distribution line along Sunnyside Avenue will be reconductored and located on new wood poles.

Approval by the California Public Utilities Commission (CPUC) is required and California Environmental Quality Act (CEQA) analyses, including Tribal consultation, are being conducted. PG&E has retained Transcon Environmental to conduct the evaluation and to do an archaeological survey of the portions subject to disturbance.

Coordination with the Native American Heritage Commission (NAHC) has been conducted and NAHC recommended that your community be contacted. The project area is located within T12S, R21E, Sections 20, 21, 28, and 29 on the Clovis, CA 7.5-minute USGS quadrangles.


Please let us know if you have any concerns with the project. Any other information that you can provide for this project area would also be helpful. If you have any questions or comments, please feel free to contact me at 559-263-5834 or wmn3@pge.com.

Sincerely,

Wendy M. Nettles

Sr. Cultural Resources Specialist

Wend, M. Att





Mailing Address 1455 E. Shaw Ave. Fresno, CA 93710 Tel: (559) 263.5834 Mobile: (559) 513.9481 Email: wmn3@PGE.com

April 5, 2012

Ms. Lorrine Planas Choinumni Tribe; Choinumni/Mono 2736 Palo Alto Clovis, CA 93611

RE: PG&E Shepherd Substation Project Distribution Circuits

Dear Ms. Planas:

The purpose of this letter is to solicit any information or comments your community might have regarding cultural resources or other areas of concern within or near PG&E's proposed Shepherd Substation Project Distribution Circuits in Clovis and Fresno County (see enclosed map). The project involves constructing approximately 2.5 miles of new buried 21 kV and 12 kV distribution lines from the proposed substation to intercept existing distribution circuits along Shepherd Avenue and Sunnyside Avenue. In addition, approximately one mile of existing distribution line along Sunnyside Avenue will be reconductored and located on new wood poles.

Approval by the California Public Utilities Commission (CPUC) is required and California Environmental Quality Act (CEQA) analyses, including Tribal consultation, are being conducted. PG&E has retained Transcon Environmental to conduct the evaluation and to do an archaeological survey of the portions subject to disturbance.

Coordination with the Native American Heritage Commission (NAHC) has been conducted and NAHC recommended that your community be contacted. The project area is located within T12S, R21E, Sections 20, 21, 28, and 29 on the Clovis, CA 7.5-minute USGS quadrangles.


Please let us know if you have any concerns with the project. Any other information that you can provide for this project area would also be helpful. If you have any questions or comments, please feel free to contact me at 559-263-5834 or wmn3@pge.com.

Sincerely,

Wendy M. Nettles

Sr. Cultural Resources Specialist

Wend, M. Att





Mailing Address 1455 E. Shaw Ave. Fresno, CA 93710 Tel: (559) 263.5834 Mobile: (559) 513.9481 Email: wmn3@PGE.com

April 5, 2012

John Davis, Chairman Kings River Choinumni Farm Tribe 1064 Oxford Avenue Clovis, CA 93612

RE: PG&E Shepherd Substation Project Distribution Circuits

Dear Mr. Davis:

The purpose of this letter is to solicit any information or comments your community might have regarding cultural resources or other areas of concern within or near PG&E's proposed Shepherd Substation Project Distribution Circuits in Clovis and Fresno County (see enclosed map). The project involves constructing approximately 2.5 miles of new buried 21 kV and 12 kV distribution lines from the proposed substation to intercept existing distribution circuits along Shepherd Avenue and Sunnyside Avenue. In addition, approximately one mile of existing distribution line along Sunnyside Avenue will be reconductored and located on new wood poles.

Approval by the California Public Utilities Commission (CPUC) is required and California Environmental Quality Act (CEQA) analyses, including Tribal consultation, are being conducted. PG&E has retained Transcon Environmental to conduct the evaluation and to do an archaeological survey of the portions subject to disturbance.

Coordination with the Native American Heritage Commission (NAHC) has been conducted and NAHC recommended that your community be contacted. The project area is located within T12S, R21E, Sections 20, 21, 28, and 29 on the Clovis, CA 7.5-minute USGS quadrangles.


Please let us know if you have any concerns with the project. Any other information that you can provide for this project area would also be helpful. If you have any questions or comments, please feel free to contact me at 559-263-5834 or wmn3@pge.com.

Sincerely,

Wendy M. Nettles

Sr. Cultural Resources Specialist

Wend, M. Att





Mailing Address 1455 E. Shaw Ave. Fresno, CA 93710 Tel: (559) 263.5834 Mobile: (559) 513.9481 Email: wmn3@PGE.com

April 5, 2012

Jim Redmoon, Cultural Resources Representative Dumma Tribal Government 1305 East Sussex Way Fresno, CA 93704

RE: PG&E Shepherd Substation Project Distribution Circuits

Dear Mr. Redmoon:

The purpose of this letter is to solicit any information or comments your community might have regarding cultural resources or other areas of concern within or near PG&E's proposed Shepherd Substation Project Distribution Circuits in Clovis and Fresno County (see enclosed map). The project involves constructing approximately 2.5 miles of new buried 21 kV and 12 kV distribution lines from the proposed substation to intercept existing distribution circuits along Shepherd Avenue and Sunnyside Avenue. In addition, approximately one mile of existing distribution line along Sunnyside Avenue will be reconductored and located on new wood poles.

Approval by the California Public Utilities Commission (CPUC) is required and California Environmental Quality Act (CEQA) analyses, including Tribal consultation, are being conducted. PG&E has retained Transcon Environmental to conduct the evaluation and to do an archaeological survey of the portions subject to disturbance.

Coordination with the Native American Heritage Commission (NAHC) has been conducted and NAHC recommended that your community be contacted. The project area is located within T12S, R21E, Sections 20, 21, 28, and 29 on the Clovis, CA 7.5-minute USGS quadrangles.


Please let us know if you have any concerns with the project. Any other information that you can provide for this project area would also be helpful. If you have any questions or comments, please feel free to contact me at 559-263-5834 or wmn3@pge.com.

Sincerely,

Wendy M. Nettles

Sr. Cultural Resources Specialist

Wend, M. Att





Mailing Address 1455 E. Shaw Ave. Fresno, CA 93710 Tel: (559) 263.5834 Mobile: (559) 513.9481 Email: wmn3@PGE.com

April 5, 2012

Mr. Stan Alec Kings River Choinumni Farm Tribe 2248 Vartikian Clovis, CA 93611

RE: PG&E Shepherd Substation Project Distribution Circuits

Dear Mr. Alec:

The purpose of this letter is to solicit any information or comments your community might have regarding cultural resources or other areas of concern within or near PG&E's proposed Shepherd Substation Project Distribution Circuits in Clovis and Fresno County (see enclosed map). The project involves constructing approximately 2.5 miles of new buried 21 kV and 12 kV distribution lines from the proposed substation to intercept existing distribution circuits along Shepherd Avenue and Sunnyside Avenue. In addition, approximately one mile of existing distribution line along Sunnyside Avenue will be reconductored and located on new wood poles.

Approval by the California Public Utilities Commission (CPUC) is required and California Environmental Quality Act (CEQA) analyses, including Tribal consultation, are being conducted. PG&E has retained Transcon Environmental to conduct the evaluation and to do an archaeological survey of the portions subject to disturbance.

Coordination with the Native American Heritage Commission (NAHC) has been conducted and NAHC recommended that your community be contacted. The project area is located within T12S, R21E, Sections 20, 21, 28, and 29 on the Clovis, CA 7.5-minute USGS quadrangles.


Please let us know if you have any concerns with the project. Any other information that you can provide for this project area would also be helpful. If you have any questions or comments, please feel free to contact me at 559-263-5834 or wmn3@pge.com.

Sincerely,

Wendy M. Nettles

Sr. Cultural Resources Specialist

Wend, M. Att





Mailing Address 1455 E. Shaw Ave. Fresno, CA 93710 Tel: (559) 263.5834 Mobile: (559) 513.9481 Email: wmn3@PGE.com

April 5, 2012

Rosemary Smith, Chairperson The Choinumni Tribe of Yokuts 1505 Bartsow Clovis, CA 93611

RE: PG&E Shepherd Substation Project Distribution Circuits

Dear Ms. Smith:

The purpose of this letter is to solicit any information or comments your community might have regarding cultural resources or other areas of concern within or near PG&E's proposed Shepherd Substation Project Distribution Circuits in Clovis and Fresno County (see enclosed map). The project involves constructing approximately 2.5 miles of new buried 21 kV and 12 kV distribution lines from the proposed substation to intercept existing distribution circuits along Shepherd Avenue and Sunnyside Avenue. In addition, approximately one mile of existing distribution line along Sunnyside Avenue will be reconductored and located on new wood poles.

Approval by the California Public Utilities Commission (CPUC) is required and California Environmental Quality Act (CEQA) analyses, including Tribal consultation, are being conducted. PG&E has retained Transcon Environmental to conduct the evaluation and to do an archaeological survey of the portions subject to disturbance.

Coordination with the Native American Heritage Commission (NAHC) has been conducted and NAHC recommended that your community be contacted. The project area is located within T12S, R21E, Sections 20, 21, 28, and 29 on the Clovis, CA 7.5-minute USGS quadrangles.

Please let us know if you have any concerns with the project. Any other information that you can provide for this project area would also be helpful. If you have any questions or comments, please feel free to contact me at 559-263-5834 or wmn3@pge.com.

Sincerely,

Wendy M. Nettles

Sr. Cultural Resources Specialist

Wend, M. Att

