### California NGV Coalition

## 2011 Natural Gas Fueling Station Directory



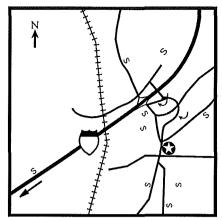
For copies of the station directory contact:

California Natural Gas Vehicle Coalition 1029 K Street, Suite 24 Sacramento, CA 95814

> Phone: 916-448-0015 Fax: 916-448-7176 Email: info@cngvc.org

# Northern California

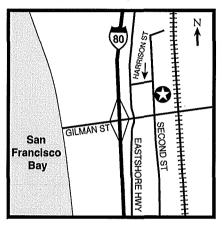
#### Auburn – PG&E Service Center



333 Sacramento Street Auburn, CA 95603 (800) 684-4648 Access: Public 24 Hrs Payment: Pre-arranged PG&E account required

From I-80 E, exit @ Maple Avenue. From I-80 W, exit @ Nevada St./Placer St. Maple Ave. becomes Auburn-Folsom Rd. Take Auburn-Folsom Rd. past the 7-11 store, then turn left on Sacramento St. Station on left.

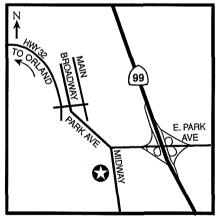
Berkeley – Trillium/City of Berkeley



1101 Second Street Berkeley, CA 94710 (800) 920-1166 Access: Public 24 Hrs Payment: All major CC

From I-80, exit for Gilman St. Turn right at Gilman St. Turn left at 2nd Street. Station is on right.

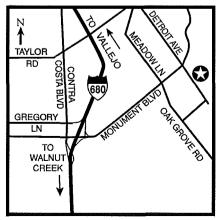




11239 Midway Chico, CA 95928 (800) 684-4648 Access: Public 24 Hrs Payment: Pre-arranged PG&E account required

Exit Hwy 99 @ Park Ave., then go west to Midway and turn south (left). Station on right.

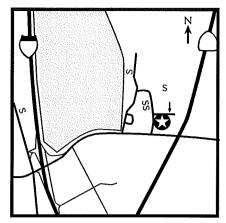
**Concord – PG&E Service Center** 



1030 Detroit Avenue Concord, CA 94518 (800) 684-4648 Access: Public 24 Hrs Payment: Pre-arranged PG&E account required

From I-680 N, exit @ Monument Blvd. Go east, then right on Detroit Ave. Station on left. From I-680 S, exit @ Gregory Ln., go left on Contra Costa Blvd., left (east) on Monument, then right on Detroit Ave.

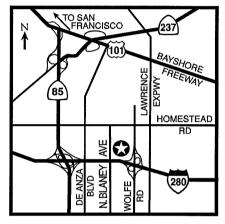
#### Concord - Pinnacle/Mt. Diablo USD



2352 Bisso Lane, Concord, CA 94520-4821 (432) 694-0202 Access: Public 24 Hrs Payment: Visa, MC, Pinnacle

From I-680 northbound, exit @ Burnett Ave. Take Burnett east to Diamond Blvd and turn left. Go to Concord Avenue and turn right. Turn left on Bisso Lane. From I-680 southbound, take Concord Avenue exit. Turn left on to Contra Costa Blvd. Turn left on to Concord Avenue. Take Concord Avenue east to Bisso Lane. Turn left on Bisso.

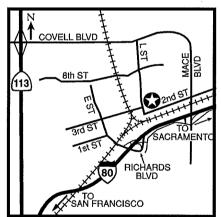
Cupertino – PG&E Service Center



10900 N. Blaney Avenue Cupertino, CA 95014-0555 (800) 684-4648 Access: Public 24 Hrs Payment: Pre-arranged PG&E account required

Exit I-280 @ Wolfe Rd. Go north on Wolfe Rd., then left (west) on Homestead Rd. Station on left (enter on Blaney Ave.)

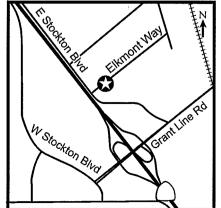
Davis – PG&E Service Center



1415 2nd Street Davis, CA 95616-4231 (800) 684-4648 Access: Public 24 Hrs Payment: Pre-arranged PG&E account required

Exit I-80 @ Mace Blvd. Go north on Mace Blvd. Turn left on 2nd Street. Travel about 2 miles. Station located before the corner of 2nd and L St. Station on the right.

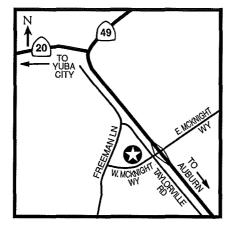
Elk Grove – Clean Energy



9050 Elkmont Way Elk Grove, CA 95624 (866) 809-4869 Access: Public 24 Hrs Payment: Clean Energy, Visa, MC, Voyager, Wright Express

From CA-99S: Take the Grant Line Road/Kammerer Road exit. Turn left onto Kammerer Road/CR-E2 N. Turn left onto E Stockton Blvd. Turn right onto Elkmont Way. From CA-99N: Take the Kammerer Road/Grant Line Road exit. Turn right onto Grant Line Rd/ CR-E2 N. Turn left onto E Stockton Blvd. Turn right onto Elkmont Way.

#### **Grass Valley – PG&E Service Center**



788 Taylorville Road Grass Valley, CA 95949-9613 (800) 684-4648 Access: Public 24 Hrs Payment: Pre-arranged PG&E account required

Exit Hwy 49 @ McKnight Way. Go west two blocks. Enter station on right.

Hayward – PG&E Service Center



24300 Clawiter Road Hayward, CA 94545-2218 (800) 684-4648 Access: Public 24 Hrs Payment: Pre-arranged PG&E account required

Exit Hwy 92 (San Mateo Bridge) @ Clawiter Rd. Go north. Station on right. (1.0) From I-880, exit @ Winton Ave., go west on Winton, then left (south) on Clawiter Rd. Station on left.

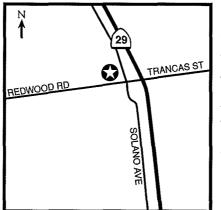
#### Marysville – PG&E Service Center



18 Seventh Street Marysville, CA (800) 684-4648 Access: Public 24 Hrs Payment: Pre-arranged PG&E account required

From Hwy 99/70/E Street: Turn east on 7th Street. Station is 9 blocks east on the right (before reaching Yuba Street).

#### Napa – Redwood Exxon



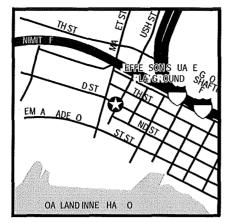
2008 Redwood Ave Napa, CA 94558-3214 (707) 252-7141 Access: Public 5:30am - 10pm Payment: Major CCs, Cash, & Napa Valley Petro.

Take Hwy 29 to the Redwood Rd./ Trancas St. exit. Go west on Redwood Rd. to Exxon station, visible from Hwy. Station on right.

43

SB GT&S 0023135

#### **Oakland – Clean Energy/Port of Oakland**



209 Brush Street Oakland, CA 94607 (866) 809-4869 Access: Public 24 Hrs Payment: Clean Energy, Visa, MC, Voyager, Wright Express

From 880 Nimitz Fwy: Take the Market St exit toward Harbor Term and merge onto 5th St. Turn left at Market St then left at 3rd St. Take 1st right onto Brush St and destination will be on the right.

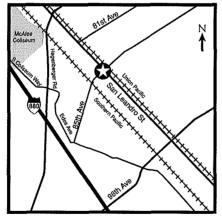
#### **Oakland – Clean Energy/Oakland Int'l Airport**



7855 Earhart Road Oakland, CA 94621 (866) 809-4869 Access: Public 24 Hrs Payment: Clean Energy, Visa, MC, Voyager, Wright Express

Exit I-880 @ Hegenberger. Proceed west on Hegenberger towards airport. Turn right on Doolittle and left on Swan. Turn right onto Earhart. Station on the left.

#### **Oakland – Clean Energy/Olympian Oil**

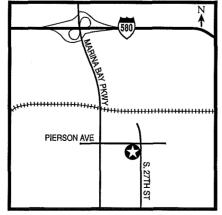


Oakland, CA 94621-1239 (866) 809-4869 Access: Public 24 Hrs Payment: Clean Energy, Visa, MC, Voyager, Wright Express

8515 San Leandro Street

From Hwy 880 Northbound: Exit Hwy 880 northbound at 98th Ave. Turn right on 98th Ave. Turn left on San Leandro Street. Station is on left. From Hwy 880 Southbound: Exit Hwy 880 southbound at Hegenberger Road. Turn left onto Hegenberger Road (away from Oakland Airport). Turn right on San Leandro Street. Station is on the right.

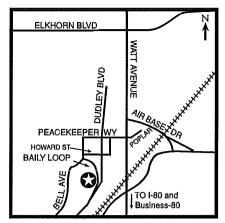
**Richmond – PG&E Service Center** 



1100 S. 27th Street Richmond, CA 94804 (800) 684-4648 Access: 7am – 5pm, M-F Payment: Pre-arranged PG&E account required

Exit I-580 @ Marina Bay Pkwy and go south. Turn left onto Pierson Ave and turn right onto 27th Street. Station on the right.

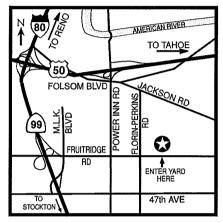
#### Sacramento – McClellan/Twin Rivers School District



4785 W. Baily Loop McClellan, CA 95652 Access: Public 24 Hrs Payment: Need to set up account Call Sue Alford (916) 566-1600 Ext. 51027

Exit I-80 & Business-80 @ Watt Ave. and go north to Peacekeeper Way. Turn left on Peacekeeper, left on Dudley, right on Baily. Station on the left.

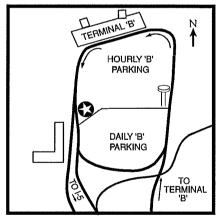
#### Sacramento – PG&E Service Center



5555 Florin-Perkins Road Sacramento, CA 95826-4870 (800) 684-4648 Access: 7am – 6:00pm M-F Payment: Pre-arranged PG&E account required

From Hwy 50, exit @ Howe Ave./ Power Inn Rd. Go south on Power Inn Rd., then left (east) on Fruitridge Rd. From Hwy 99, exit at Fruitridge Rd. and go east. Enter PG&E facility on Fruitridge Rd. on left, past Florin-Perkins Rd. intersection.

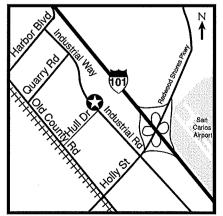
#### Sacramento – Sacramento Int'l Airport



7001 Airport Blvd Sacramento, CA 95837-1108 (916) 874-0629 (Dan Franey) Access: Public 24 Hrs Payment: Airport Card

Exit I-5 @ Airport exit. Stay on the "B" loop. Station on left, across from air cargo companies.

San Carlos – PG&E Service Center



275 Industrial Way San Carlos, CA 94002 (800) 684-4648 Access: Public 24 Hrs Payment: Pre-arranged PG&E account required

From Hwy 101 northbound, exit @ Holly St. Take Holly St. west to Industrial Way, then north (right) on Industrial Way. From Hwy 101 southbound, exit @ Harbor Blvd. and go west on Harbor. Turn south (left) on Industrial. Station on left.

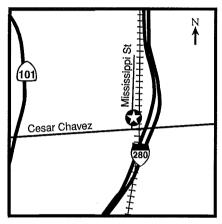
#### San Francisco – Clean Energy/Olymplan Oil



2690 Third Street San Francisco, CA 94107 (866) 809-4869 Access: Public 24 Hrs Payment: Clean Energy, Visa, MC, Voyager, Wright Express

Exit Hwy 101 @ Cesar Chavez. Turn left onto Third Street. Station on the left.

#### San Francisco – Clean Energy/Yellow Cab Co-op



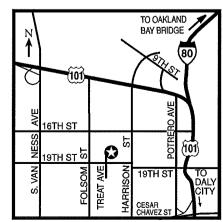
1200 Mississippi Street San Francisco, CA 94107-3436 (866) 809-4869 Access: Public 24 Hrs Payment: Clean Energy, Visa, MC, Voyager, Wright Express

From Hwy 101 N: Exit to Hwy 280 North. Take Cesar Chavez Exit. Turn left on Cesar Chavez. Turn right on Mississippi. You must go through a controlled gate to get to the station. From Hwy 101 S: Exit at Cesar Chavez Street. Follow Cesar Chavez Street East/Bayshore Blvd. Turn left

on Cesar Chavez. Turn left on Mississippi Street. Station is on left.

From Hwy 280 S: Take Hwy 280 south from downtown SF. Take 25th Street/ Army Street exit. Turn left on Pennsylvania Ave. Turn right on Army Street. Turn right on Mississippi. Station is on left.

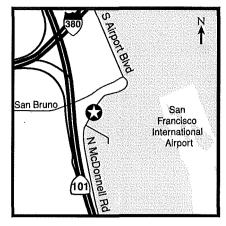
#### San Francisco – PG&E Service Center



536 Treat Avenue San Francisco, CA 94110-2014 (800) 684-4648 Access: 7:00am – 4:30pm M-F Payment: Pre-arranged PG&E account required

Exit Hwy 101 N @ 9th St. exit. Go north to Harrison St. Go left (south) on Harrison St. to 19th St. Turn right on 19th St., then right (north) on Treat Ave. From Hwy 101 S, exit @Potrero Ave./Cesar Chavez St. Go north on Potrero Ave., turn left on 19th St., right on Harrison St., left on 19th, then right on Treat Ave. Enter PG&E gate.

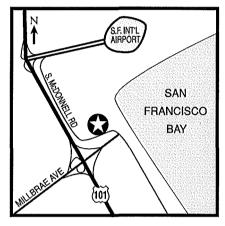
#### San Francisco – Clean Energy/San Francisco Int'l Airport



790 North McDonald Road San Francisco, CA 94128-3114 (866) 809-4869 Access: Public 24 Hrs Payment: Clean Energy, Visa, MC, Voyager, Wright Express

From Hwy 101: Exit at San Bruno Ave and go east on San Bruno Ave to South Airport Blvd then turn right (on to Mc-Donnald Road). Station is on the right. From Hwy 380: Exit at South Airport Blvd. and go south past San Bruno Ave onto McDonald Road. Station is on the right.

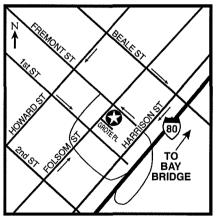
#### San Francisco – Trillium/S.F. International Airport



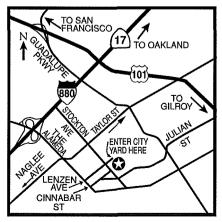
South View Lot San Francisco, CA 94128 (800) 920-1166 Access: Public 24 Hrs Payment: Trillium

From Hwy 101, exit at Millbrae Ave. Go east on Millbrae until it ends at South McDonnell Rd. Turn left onto South McDonnell. Station on right.

#### San Francisco – PG&E Service Center



San Jose – PG&E Service Center



425 Folsom Street San Francisco, CA 94105-2605 (800) 684-4648 Access: Public 24 Hrs, No Public Fueling Between 9:00am – 12Noon M-F while PG&E vehicles fill Payment: Pre-arranged PG&E account required

From I-80 N, exit at 7th St. and turn left. Go to Folsom St. and turn right. From I-80 southbound, exit at Fremont St. Take Fremont St. to Howard St. Turn left on Howard St., then left on 1st St., then left on Folsom St. Station on right.

308 Stockton Avenue San Jose, CA 95126-2764 (800) 684-4648 Access: 7:30am – 5:00pm M-F Payment: Pre-arranged PG&E account required

Exit I-880 @ The Alameda. Go south one mile to Lenzen Ave. Turn left (east).

From Hwy 101 S, exit at Guadalupe Pkwy. Go south to Julian St. and turn right. Turn right @ Stockton Ave. and right on Lenzen Ave. Station on right.

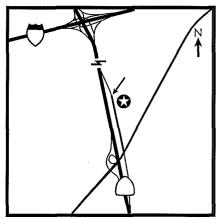
#### San Jose – Pinnacle/San Jose International Airport



2151 Airport Blvd San Jose, CA 95112 Phone: (432) 694-0202 Access: Public 24 Hrs Payment: Visa, MC

From highway 101 S, Pass Montague Expressway, West Trimble road, Exit South on Guadalupe Parkway (Hwy. 87) to Airport Parkway, Turn Right to Terminal A. Follow signs to rental cars. Station on left where sign indicates right turn to rental cars, or follow signs. From Coleman Avenue Turn onto Airport Blvd, continue past Termanal A. Follow signs to Rental car location. Left turn at the next light the CNG Station parking area.

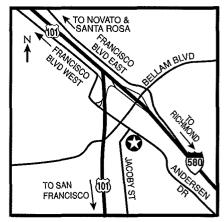
San Jose – Pinnacle/San Jose USD



2230 Unified Way San Jose, CA 95124 (432) 694-0202 Access: Public 24 Hrs Payment: Visa, MC, Pinnacle

From I-280, go south on Hwy 86. Exit Hwy 87 at Curtner Avenue. Unified Way is the northbound on-ramp for Hwy 87. Station is on the right.

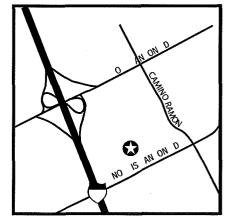
#### San Rafael – PG&E Service Center



1220 Andersen Drive San Rafael, CA 94901-5332 (800) 684-4648 Access: 7:00am – 5:00pm M-F Payment: Pre-arranged PG&E account required

From Hwy 101 N, exit @ Richmond Bridge. Turn right on Bellam Blvd., left on Andersen Dr. From Hwy 101 S, exit @ Francisco Blvd., go to Andersen Dr., turn left. From I-580 westbound, exit @ Bellam Blvd. Turn left on Bellam Blvd., left on Andersen Dr. Station on right.

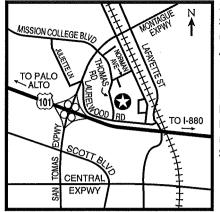
San Ramon – Pinnacle/UPS



4500 Norris Canyon Road San Ramon, CA 94583 Access: Public 24 Hrs Payment: Visa, MC

From 1-680: Take exit 36 for Crow Canyon Rd and turn right at Crow Canyon Rd. Take the 2nd right onto Camino Ramon then take the 2nd right onto Camino Ramon and the destination will be on the right.

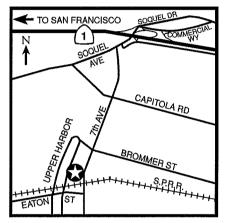
#### Santa Clara – Pinnacle/Specialty Solid Waste & Recycling



3351 Thomas Road Santa Clara, CA 95054-2060 (432) 694-0202 Access: Public 24 Hrs Payment: Visa, MC

Exit Hwy 101 @ San Tomas Expwy/ Montague Expwy and go north on Montague Expwy. Turn right on Laurelwood Rd., then left on Thomas Rd. Station on right.

#### Santa Cruz – PG&E Service Center



615 7th Avenue Santa Cruz, CA 95062-2795 (800) 684-4648 Access: 8:00am – 6:00pm M-F Payment: Pre-arranged PG&E account required

Exit Hwy 17 to Hwy 1 (east) toward Monterey. Exit Hwy 1 @ Soquel Ave. and go west. Proceed to 7th Ave. and turn left (south). Station on right.

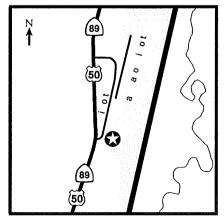
#### Santa Rosa – PG&E Service Center



3965 Occidental Road Santa Rosa, CA 95401-5898 (800) 684-4648 Access: Public 24 Hrs Payment: Pre-arranged PG&E account required

Exit Hwy 101 @ Hwy 12. Go west on Hwy 12. Exit @ Stony Point Rd. and proceed across intersection on Occidental Rd. Station on right.

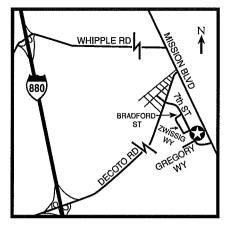
South Lake Tahoe – Pinnacle



1901 Airport Road South Lake Tahoe, CA 96150 (432) 694-0202 Access: Public 24 Hrs Payment: Pinnacle, Visa, MC

Station located at Lake Tahoe Airport. From Hwy 50, turn at Airport Road. Station is in corner of airport parking lot.

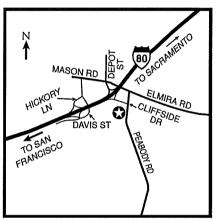
#### **Union City – City of Union City**



34650 Seventh Street Union City, CA 94587 (510) 675-5371 Access: Public 24 Hrs Payment: Visa and MC

From I-880, exit at Decoto Rd. and go east. Take Decoto to 7th St. & turn right. Station on right.

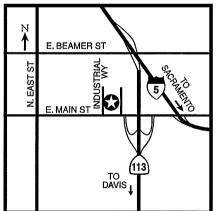




158 Peabody Road Vacaville, CA 95687-4729 (800) 684-4648 Access: Public 24 Hrs Payment: Pre-arranged PG&E account required


From I-80 eastbound, exit @ Peabody Rd. From I-80 westbound, exit @ Mason Rd./Travis AFB. Go right on Mason Rd. and bear right. Go right on Peabody Rd. Station on right.

#### Woodland – Yolo Co. Transportation District

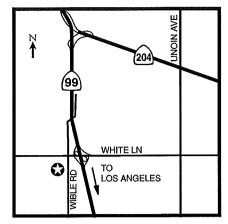


350 Industrial Way Woodland, CA 95776-6012 (432) 694-0202 Access: Public 24 Hrs Payment: Visa, MC

From I-5 northbound, exit @ Main St. Go left (west) on Main St., then right on Industrial Way. From I-5 southbound, exit @ Main



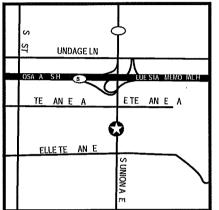
#### **Bakersfield – PG&E Service Center**



4101 Wible Road Bakersfield, CA 93313-2621 (800) 684-4648 Access: Public 24 Hrs Payment: Pre-arranged PG&E account required

Exit Hwy 99 @ White Lane. Go west to Wible Rd., then south 1/8 mile. Station on right.





705 South Union Avenue Bakersfield, CA 93307 (661) 852-5804 Access: Public 24 Hrs Payment: Visa, MC

From CA-99: Take the exit onto CA-58 E toward Mojave/Tehachapl. Take the Union Ave/CA-204 exit and turn right at S Union Ave. Destination will be on the right.

#### **Caruthers – Southwest Transportation Agency**



Caruthers, CA 93609 Phone: (559) 644-1000 Access: 5:30am to 5pm Mon-Fri Payment: Visa, MC

16644 S. Elm Ave

From Hwy 99 South: In Fresno, exit Hwy 41 south. Go 16 miles south on Hwy 41 to Elkhorn Avenue. Turn right on Elkhorn Ave then right on Elm Avenue. Turn right into station from Elm Avenue.

#### Delano – City of Delano



725 S. Lexington Street Delano, CA 93215-3617 (661) 721-3350 Access: Public 24 Hrs Payment: Visa, MC, Wright Express, Voyager, Discover

From Hwy 99, exit at Woollomes Avenue. Turn east on Woollomes Ave. (left from southbound, right from northbound) and proceed to Lexington St. Turn left on Lexington. Station on left.

#### **Exeter – City of Exeter**



350 W. Firebaugh Avenue Exeter, CA 93221 (559) 592-3318 Access: Public 24 Hrs Payment: Visa, MC

From CA-65: Take Ave 276/E Firebaugh Ave exit west and the destination will be on the left.





3754 E. California Avenue Fresno, CA 93702 (800) 684-4648 Access: Public 24 Hrs Payment: Pre-arranged PG&E account required

From Hwy 99 N: Take exit 130 East Jensen Ave. Turn right and travel east 0.7 mi.(Turns Into Jensen Bypass). Turn left on S Pullman Ave, then left again onto E Jensen. Follow the road around as it turns into S Orange Ave. Travel north on S. Orange for 1 mile to E. California Ave. Turn right onto E. California- travel east 0.2 mile. Station is on the right.

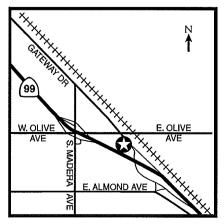
#### Los Banos - PG&E Los Banos Service Center



940 I Street Los Banos, CA 93635 (800) 920-1166 Access: Public 24 Hrs Payment: Pre-arranged PG&E account required

From 152 (E Pacheco Blvd) turn left onto I Street. Turn right on 10th Street. Access to fuel island is from driveway on left through parking lot.

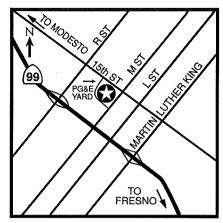
#### Madera – Tesei Petroleum



1300 S. Gateway Drive Madera, CA 93637-4700 (559) 673-3597 Access: Public 24 Hrs Payment: Tesei Card, CFN, & Fleet-Star (all hrs) Also Accepts MC, Visa and Cash from 8-5 M-F

From Hwy 99 N: Take Gateway Dr. exit. Station is 0.4 mi North on left.

#### Merced – PG&E Service Center



624 W. 15th Street Corner of "M" & 15th Streets Merced, CA 95348-2404 (800) 684-4648 Access: Public 24 Hrs Payment: Pre-arranged PG&E account required

From Hwy 99 N, exit at Martin Luther King. Turn right on M.L.K., and left on 15th St. Station in PG&E yard on left. From Hwy 99 southbound, exit @ R St. Go left on R St., then right on 15th St. to station on right.

#### **Porterville – City of Porterville**



555 N. Prospect Street Porterville, CA 93257 (559) 782-7517 Access: Public 24 Hrs Payment: Visa, MC

From CA-65: Take the Henderson Ave exit and turn west at W Henderson Ave. Turn left at N Prospect St and the destination will be on the right.

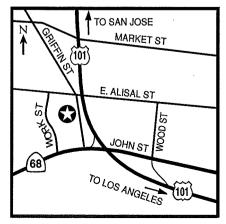
#### **Reedley – Kings Canyon Unified School District**



675 W. Manning Ave Reedley, CA. 93654 (559) 305-7065 (559) 351-6984 Access: Public 6am to 9pm Monday thru Friday other times by arrangement Payment: Visa, MC, Voyager, Wright Express

From Hwy 99: Exit at E. Manning Ave. and go East. E. Manning becomes W. Manning. Entrance to school bus yard on right after crossing N. Reed Ave.

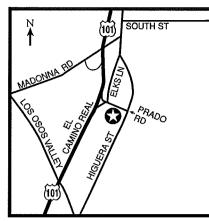




390 Griffin Street Salinas, CA 93901-4304 (800) 684-4648 Access: Public 24 Hrs Payment: Pre-arranged PG&E account required

From Hwy 101 N, exit at Wood St. & turn left on John St. Turn right on Work. Right on E.Alisal. Then right on Griffin St. From Hwy 101 S, exit at John St. Go west on John St., then right (north) on Work St., then right on E. Alisal St. Station at corner of E. Alisal St. & Griffin St.

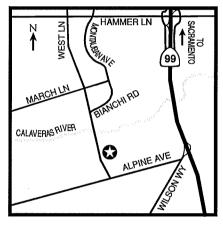
#### San Luis Obispo – Clean Energy/J.B.Dewar Fuels



75 Prado Road San Luis Obispo, CA 93401 (866) 809-4869 Access: Public 24 Hrs Payment: Clean Energy, Visa, MC, Voyager, Wright Express

From Hwy 101 N, exit @ Prado Rd. Station on right. From Hwy 101 southbound, exit @ Madonna Rd. Turn right (east) on Madonna Rd., right (south) on Higuera St. and right (west) on Prado Rd. Station on left.





4040 West Lane Stockton, CA 95204-2436 (800) 684-4648 Access: Public 24 Hrs Payment: Pre-arranged PG&E account required

From Hwy 99, exit @ Hammer Lane and go west. Turn south onto West Lane. Station is on the left after you pass over the Calaveras River.

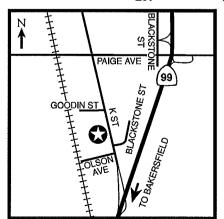




401 East H Street Tehachapi, CA 93561-1410 (661) 822-2115 Access: Public 24 Hrs Payment: MC, Visa

From Hwy 58, exit at Mill St. and go south. Turn east (left) on East H St. and go 5 blocks. Station on left.

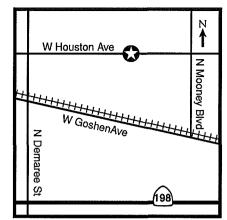
#### Tulare – Clean Energy/Tulare City Yard (CNG & LNG)



3989 South K Street Tulare, CA 93274 (559) 684-4318 Access: Public 24 Hrs Payment: Visa, MC, Discover, Wright Express

From Hwy 99 S exit @ Paige Ave. Turn left (South) on K Street. Travel 1.2 mile. Station on right.

#### Visalia – Pinnacle/Visalia Unified School District



2425 W. Houston Ave Visalia CA. (432) 694-0202 Access: Public 24 Hrs Payment: Visa, MC, Pinnacle

From Hwy 99: Exit at Hwy 198 and go East. Exit on Demaree Rd and go left (North). Turn right on Houston and right into lot just past Woodland.





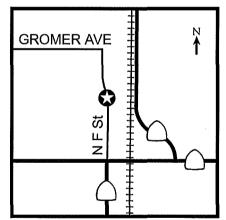
Visalia, CA 93292 (432) 694-0202 Access: Public 24 Hrs Payment: Visa, MC, Voyager, Pinnacle CNG

419 N. Cain Street

From Hwy 99: Take 198 and go east 7.3 miles. In Visalia exit 198 at Ben Maddox Way. At the off-ramp turn right at E. Noble Ave. Turn right on Ben Maddox Way. Continue north to Main. Turn left on N. Cain St. Station on left.

Wasco – City of Wasco

36



501 N. "F" Street Wasco, CA 93280 Access: Public 24 Hrs Payment: MC, Visa

From Highway 99 - take CA 46 West toward Wasco/Paso Robles. Turn right at F Street. Station is on left.